


2024 MARINE CATALOGUE

# CONTENTS

Sonar Technology	04
Cartography and Apps	14
Build, Manage and Control	26
Marine Entertainment	36
Chartplotters	42
Trolling Motors	52
Radar	58
Instruments	64
Communications	70
Sonar Black Boxes	78
Fishfinders	82
Autopilots	86
Cameras	94
Wearables and Handhelds	100
Accessories	104
Specifications	106
Support	114







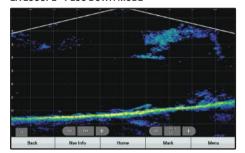
# LIVESCOPE PLUS

The best of the best just got better with the LiveScope Plus System. Offering improved resolution, reduced noise, clearer images and better target separation, it features built-in stabilisation to keep the sonar image steady on your compatible chartplotter, even in rough conditions. Now it's easier than ever to see structure, bait and fish swimming around your boat in real time.

Part no: 010-02706-00 Panoptix LiveScope Plus System w/ LVS34 and GLS10

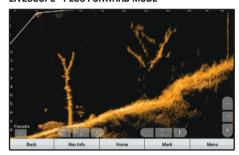
# THREE MODES IN ONE TRANSDUCER

### LIVESCOPE™ PLUS DOWN MODE




View live, easy-to-interpret scanning sonar images of structure and swimming fish in incredible detail below your boat.

### LIVESCOPE™ PLUS FORWARD MODE



Scout ahead of your boat to see what's happening in real time by scanning sonar images of structure and fish up to 200' away.

### LIVESCOPE™ PLUS PERSPECTIVE MODE



An ideal sonar mode for shallow water, this mode lets you see under the water with a view from your perspective above the water.

# LIVESCOPE PLUS SCANNING SONAR SYSTEM

010-02706-00 Panoptix LiveScope Plus System w/ LVS34 and GLS10



Includes a compact GLS 10 sonar black box with LVS34 transducer and simple plug-andplay Garmin Marine Network connector to install easily and integrate seamlessly with your compatible Garmin chartplotter1. With support for Forward, Down and Perspective mode views, now it's easier than ever to see the structure, bait and fish around your boat in real time. Available with Perspective Mode Mount, trolling motor barrel mount and shaft mount options.

# VESCOPE™ PLUS LVS34 TRANSDUCER

010-02706-10 LiveScope Plus LVS34.Transducer only



Easily upgrade your current LiveScope system black box (GLS 10 sonar module) with a new LVS34 transducer. Don't miss a thing with supported forward, down and perspective mode views and necessary mount.

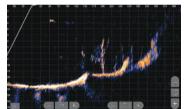
# LIVESCOPE™ XR SYSTEM

You didn't think it could get better, but it did with the extended range of the LiveScope™ XR System. It's the latest in LiveScope technology, now for coastal and open-water fishing. The XR transducer offers live scanning sonar up to 350' in saltwater and up to 500' in freshwater in three modes. Adjust the transducer to fit where you fish; use LiveScope™ Forward mode to see around your boat, LiveScope™ Down mode to see directly below your boat and Perspective mode for an overhead sonar view that's perfect for scouting open water or shorelines.

Part no: 010-02719-00 Panoptix LiveScope XR System w/LVS62XR and GLS10



### LOOK DEEPER



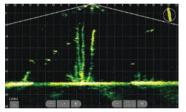
Explore the deep with extended-range, live-scanning sonar depths up to 500' in Freshwater and 350' in Saltwater.

## TAKE A CLOSE VIEW



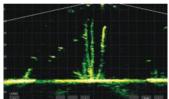
Find fish circling close to your boat. Compress range gives you clear views of waters around your hull.

### **IMAGE STABILISATION**



A built-in stabilisation system keeps the sonar image steady on your compatible chartplotter, even in rough conditions.

#### **VIVID COLOUR PALETTES**



Choose from seven vivid colour options to see fish and structure with maximum contrast and clarity.

# South Control

# LIVESCOPE™ XR LVS62 TRANSDUCER

010-02719-10

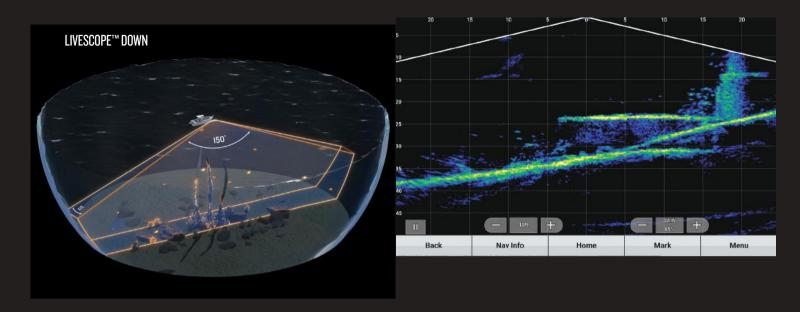
Want to optimise your existing LiveScope sonar's GLS™ 10 black box for coastal and open-water fishing? Just add the LVS62 transducer to your setup. Get all the detail and clarity your system is built to deliver.

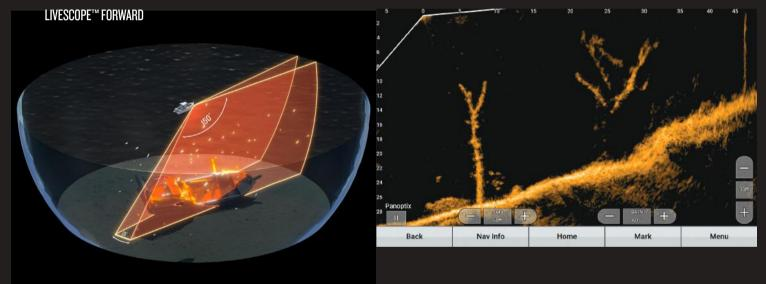
# LIVESCOPE™ XR SONAR SYSTEM

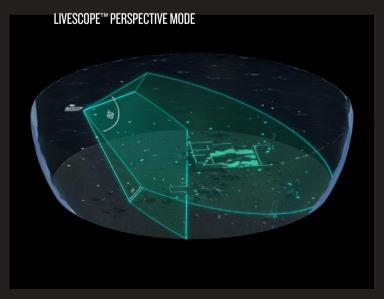
010-02719-00

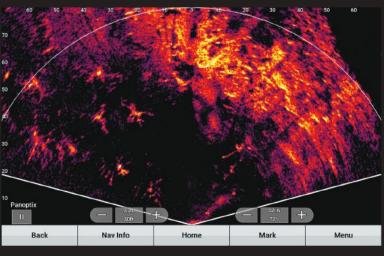
Includes a compact GLS™ 10 sonar black box with LVS62 transducer and offers easy installation with a plug-and-play Garmin Marine Network connector for seamless integration with your compatible Garmin chartplotter¹. Now it's easier than ever to see the structure, bait and fish around your boat — in real time — with support for forward, down and perspective mode views.











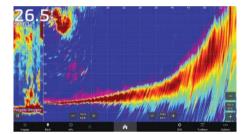
# PANOPTIX" ALL-SEEING SONAR

Panoptix sonar is opening up a new world for serious fishermen. It makes it possible to see fish and bait swimming, in real time, around or under your boat — even when the boat is not moving.

# PANOPTIX FORWARD

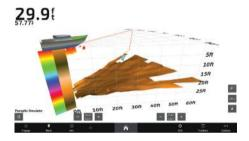
Includes 3 forward views: LiveVü Forward, RealVü 3D Forward and FrontVü<sup>1</sup>.

### LIVEVÜ FORWARD




Provides a live sonar look at fish swimming and moving toward or away from the boat. Cast right at fish. See your lure. See fish react to your lure. See and feel the strike.

### REALVÜ 3D FORWARD



Scans the area in front of your boat, creating a forward-looking 3D view of the bottom, structure and fish.

### FRONTVÜ

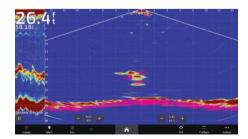


To help give you time to avoid collisions with submerged obstacles, FrontVü shows underwater obstructions within a 300-foot range as you approach them in real time<sup>2</sup>.

# **PANOPTIX DOWN**


Includes 3 downward views: LiveVü Down, RealVü 3D Historical, and RealVü 3D Down.

# LIVEVÜ DOWN



Shows real-time moving sonar images of small baitfish and large target fish swimming below your boat and pinpoints their distance left or right and their depths.

# REALVÜ 3D HISTORICAL



Scrolls through sonar data as the boat moves to show the history of the entire water column from the bottom to the surface and all of the fish in between.

# REALVÜ 3D DOWN



Scans below the boat – front to back and side to side – to construct a full 3D view of the area under the boat, letting you see contour changes, fish and structure, even while stationary.


# PANOPTIX ALL-SEEING SONAR

# PANOPTIX FRONTVÜ SONAR

Part no: PS51-TH: 010-01753-00



Multibeam thru-hull transducer with premium FrontVü forward-looking sonar helps you avoid running aground¹ by displaying the bottom ahead of your boat in real time on your chartplotter. It also includes LiveVü Forward sonar to give you the unique ability to see fish — even divers — swimming in real time under and ahead of your boat with a 300-foot forward range.



THE HINEHD						
THE LINEUP	<b>PS21-TM</b> 010-01588-01	<b>PS22-TR</b> 010-01945-00	<b>PS30</b> 010-01284-00	<b>PS31</b> 010-01284-01	<b>PS51-TH</b> 010-01753-00	<b>PS60</b> 010-01406-00
RealVü 3D Down			•			•
RealVü 3D Historical			•			•
LiveVü Down		•	•			•
RealVü 3D Forward				•		
LiveVü Forward	•	•		•	•	
FrontVü Forward	•	•		•	•	
Independent Power Connection	•	•	•	•	•	•
Transom Mount Included	•2		•	•2		
Trolling Motor Mount Included		•		•		
Thru-Hull Mount and Fairing Block					•	•

<sup>&</sup>lt;sup>1</sup> The ability to effectively avoid running aground with FrontVü sonar decreases as speed rises above 8 knots





# SCANNING SONAR SYSTEM

# **ULTRA HIGH-DEFINITION**




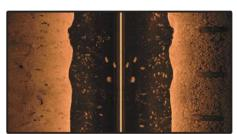
The Ultra High-Definition Scanning Sonar redefines scanning sonar. See everything below and off to the sides of your boat in amazingly sharp, crisp detail. The UHD transducers provides image details so clear and precise, you can actually see fish hanging just off branches of submerged trees, brush and rocks. You can see size differences between bigger and smaller fish and even see individual fish swimming in bait balls.

Share Ultra High- Definition scanning sonar images seamlessly across multiple networked chartplotters<sup>1</sup>. You can also add optional Panoptix all-seeing sonar to your networked sonars.

# SEE EVERYTHING

Clarity and detail are redefined with the Ultra High-Definition scanning sonar system. It delivers greater resolution by putting more power on targets with a higher frequency range than conventional marine sonar technologies.

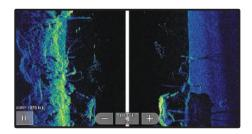


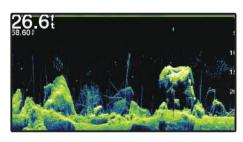


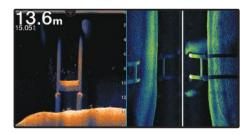


# **VIVID COLOUR PALETTE**

See fish and structure in colorful detail with vivid colour palettes. See fish and structure in colorful detail with scanning sonar.



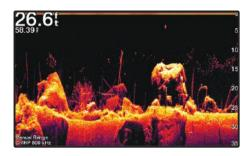


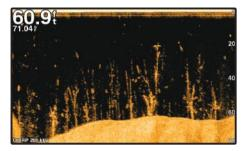


# **ULTRA HIGH-DEFINITION**

# **UHD CLEARVÜ**

ClearVü with CHIRP technology is high-frequency sonar that delivers an amazingly clear picture of what's under your boat. ClearVü produces an ultra-clear image for a more detailed representation of objects, structure and fish.



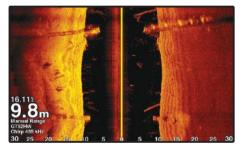


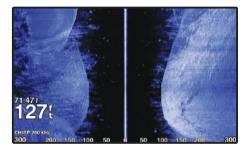


# **UHD SIDEVÜ**

SideVü with CHIRP technology provides a highly detailed, high-resolution image of structure and fish off to either side of your boat. It's excellent for scouting, finding fish and the right types of structures for successful fishing.

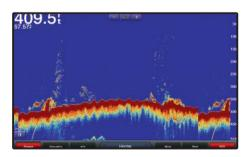


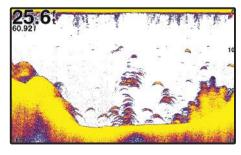


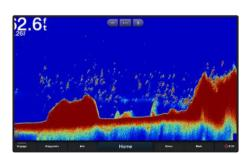



# TRADITIONAL CHIRP SONAR

Garmin CHIRP traditional sonar sends a continuous sweep of frequencies ranging from low to high. This sweep of frequencies provides a wide range of data to create an amazingly clear, high resolution image.











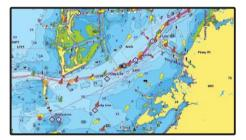
# GARMIN NAVIONICS+™ CHARTS

Worlwide coverage available

# INTEGRATED MAPPING FOR GARMIN CHARTPLOTTERS


You haven't seen Garmin cartography like this before. With integrated Garmin and Navionics content, it renders a whole new look and feel on your chartplotter<sup>1</sup>, with a vibrant colour palette and popular Navionics style chart presentation. For offshore or inland waters, this all-in-one solution offers detail-rich mapping of coastal features, lakes, rivers and more — with shaded depth contours and access to daily updates via the ActiveCaptain® app. Advanced Auto Guidance+ technology<sup>2</sup> offers a suggested dock-to-dock path to your destination. And multiple shading options aid in shallow water navigation and make it easy to select depth ranges for the best fishing spots.

#### ADVANCED CHART DETAIL



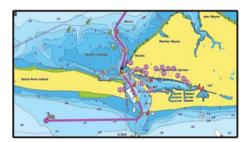
Integrated Garmin and Navionics content, with an updated colour palette and Navionics style appearance, offers exceptional coverage, clarity and detail on your chartplotter.

#### **DETAILED CONTOURS**



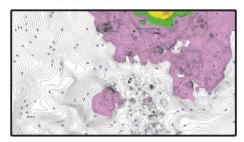
Up to 1' contours provide a more accurate depiction of bottom structure, so you can catch more fish and navigate with confidence.

#### **AUTO GUIDANCE+**



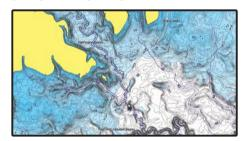
Built-in Auto Guidance+ technology¹ uses your desired depth and overhead clearance, along with chart data and frequently traveled routes, to calculate a suggested path to follow from dock to dock. This results in smoother, more detailed routes, and it now calculates even faster.

#### **DEPTH RANGE SHADING**



Select high-resolution depth range shading for up to 10 depth ranges to view your target depth at a glance.

#### SHALLOW WATER SHADING



Shallow water shading for a user-defined depth gives a clearer picture of shallow waters to avoid when navigating.

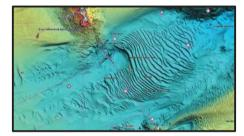
# GARMIN NAVIONICS VISION+ CHARTS

Worlwide coverage available

# PREMIUM MAPPING FOR GARMIN CHARTPLOTTERS

Our premium cartography solution for Garmin devices adds even more graphical content and visual dimension to the standard Garmin Navionics+ feature set. Covering offshore and inland waters, this all-in-one mapping package lets you navigate seamlessly with such additional onscreen aids as high-resolution relief shading, 3-D perspective views, and overhead visual reference from aerial photography and satellite imagery. Enhancing your situational awareness, these extra features help you navigate unfamiliar waters, marinas, shorelines, ports and more with confidence.

#### RELIEF SHADING



Highly detailed shading that combines colour and shadow to provide an easy-to-interpret, clearer view of bottom structure than contour lines alone.

#### HIGH-RESOLUTION SATELLITE IMAGERY



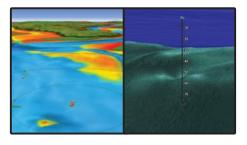
High-resolution satellite imagery overlaid with navigational charts gives you a realistic view of your surroundings — ideal for entering unfamiliar harbors or norts

#### **AERIAL PHOTOGRAPHY**



Aerial and surface photography of ports, bridges, docks, navigational landmarks and more provides a better sense of your surroundings above the waterline.

# 3D VIEWS

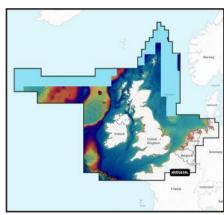


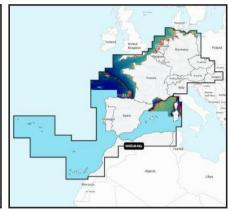
MarinerEye and FishEye views provide 3-D representations of the surrounding area above and below the waterline.

# GARMIN NAVIONICS+™ & GARMIN NAVIONICS VISION+™

# LARGE COVER AREAS

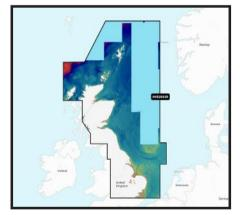
UK, Ireland & Holland	Europe - Central & West	
EU628L	EU646L	

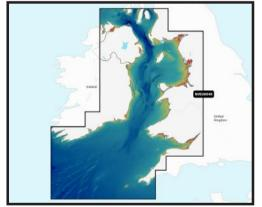


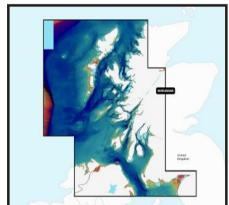


# **REGULAR COVER AREAS**

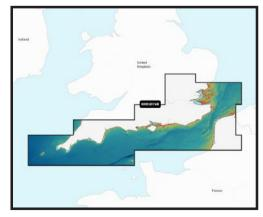
Great Britain, Northeast Coast	Irish Sea	Scotland, West Coast	UK & Ireland Lakes & Rivers	England, South Coast	Irland, West Coast
EU003R	EU004R	EU006R	EU072R	EU074R	EU075R

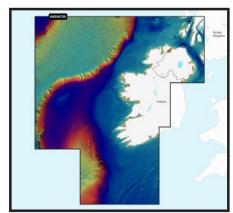












For more information and world wide coverages, please visit www.garmin.com



# NAVIONICS\*+ CHARTS

**NAVIONICS** 

Worldwide coverage available

# INTEGRATED MAPPING FOR THE WIDEST RANGE OF CHARTPLOTTERS

It's all about knowing your way on the water — with cartography you can trust. That's why the boaters who trust and rely on the Navionics brand have made it the world's No. 1 marine mapping provider¹. Seamlessly combining offshore and inland content, this all-in-one solution offers clear, reliable cartography for the widest range of chartplotter brands. Navionics+ and Platinum+ cartography is available on microSD™ cards for easy installation on your compatible marine device.

Start out from day one with up-to-date charts. An included one-year subscription provides access to daily updates, advanced features and so much more. Plus, all new coverage areas are aligned across standard and premium products, with combined coastal and lake content, making it easier to choose the right mapping solution for your needs.

The same detailed marine and lake charts are also available with the Navionics Boating app on your compatible Apple® or Android™ mobile device. Simply download the app and purchase your charts of choice to access top-of-the-line maps right from your phone.

# NAVIONICS+

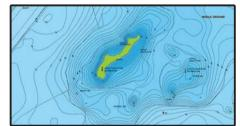
For offshore or inland waters, this all-in-one solution offers detail-rich integrated mapping, up to 1' (0.5 meter) HD contours, advanced features<sup>2</sup> such as dock-to-dock route guidance technology<sup>2</sup> and access to daily updates via the Navionics Chart Installer software.

### NAUTICAL CHART



Essential cartographic reference detail for cruising, sailing and fishing: port plans, safety depth contours, marine services, tides and currents, and navigation aids.

# SONARCHART™ HD BATHYMETRY



For improved fishing and navigation, SonarChart™ HD bathymetry maps display up to 1' (0.5 meter) contours for a more detailed depiction of bottom

### **COMMUNITY EDITS**



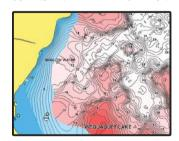
Download the Community Edits content layer to any Navionics card and view this valuable local information, contributed by Navionics Boating app users, on your compatible chartplotter.

#### DOCK-TO-DOCK ROUTE GUIDANCE



Navionics advanced route guidance technology<sup>3</sup> uses your boat settings, along with chart data and frequently traveled routes, to calculate a suggested path to follow from dock to dock.

#### SONARCHART LIVE MAPPING FEATURE



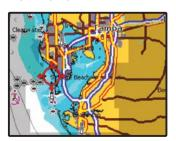
Create your own maps on the fly. Watch new up to 1' (0.5 meter) HD bathymetry maps develop in real time as your boat moves along the water.

#### ADVANCED MAP OPTIONS



Change the way you view Navionics charts and focus on the details that matter most to you. Highlight shallow areas, adjust contour density or select a fishing range.

#### PLOTTER SYNC



Transfer routes and markers, update charts and more between your plotter card and mobile app — wirelessly. You can even activate or renew your card's subscription and upload sonar logs.

# PLATINUM+ CHARTS

**NAVIONICS** 

# PLATINUM+ OVERLAYS AND FEATURES


Designed with the most demanding boaters and serious anglers in mind, all the marine content of Navionics+ is enhanced with additional viewing options that take your boating experience to the next level.

# PLATINUM+

### INTEGRATED COASTAL AND INLAND LAKES COVERAGE

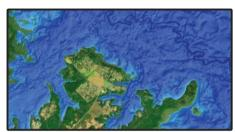
A comprehensive, all-in-one map solution, Platinum+ cartography combines premium marine content on oceans, major rivers and seas with freshwater inland mapping for more than 42,000 lakes worldwide.

### HIGH-RESOLUTION RELIEF SHADING



The relief shading feature brings bottom detail to life, from shallow flats to deep offshore canyons, in a vivid, colorful representation that helps boaters gain a better understanding of bottom topography.

### SATELLITE IMAGERY WITH SONARCHART™ SHADING OVERLAY



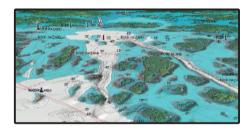
Created from SonarChart 1' contour data, varying shades of blue reveal changes in depth such as channels and drop-offs to improve situational awareness and give clear, visual cues to fish-holding structure

### **AERIAL PHOTOGRAPHY**



Aerial and surface photography of ports, marinas, bridges, docks, boat ramps, dams and navigational landmarks offers superior situational awareness.

### 3D VIEW



Unique 3D views provide additional perspective, both above and below the water.



# NAVIONICS® BOATING APP

# **NAVIONICS**



For cruising, fishing, sailing, diving and all your other activities on the water, the Navionics Boating app brings detailed offshore marine and inland lake charts to your compatible mobile device so they're on hand wherever you go. As a companion to the chartplotter or on its own, the app delivers detailed chart content, relief shading overlays and useful functionality in a convenient and easy to use format.

In addition to all the great chart content, your one-year renewable subscription lets you access daily updates and powerful advanced features before, during and after your trip.

# SPECIAL NAVIONICS BOATING APP FEATURES

Relief shading overlays use colour and shadow to provide boat owners with a better understanding of bottom topography for improved fishing and diving

Auto Guidance+ technology uses your desired depth and overhead clearance, along with chart data and navigation aids, to give you a suggested dock-to-dock path to follow<sup>1</sup>


The Connections feature keeps you in touch with your friends and fellow boaters; and allows you to share your live location and tracks, routes and markers

Local edits from Boating app users and the ActiveCaptain® Community are integrated within the app

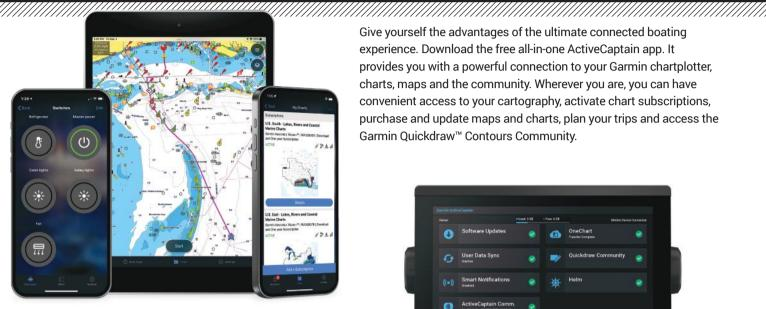
SonarChart™ Live mapping feature lets you create your own 1'/0.5 meter contour HD bathymetry maps in real time while navigating

Access real-time weather data, daily and hourly forecasts, as well as wind, weather buoys, tides and currents overlaid on your map

The Boating app is available as a separate purchase for Apple® and Android™ devices and offers a free trial before subscribing



# **ACTIVECAPTAIN® APP**



Give yourself the advantages of the ultimate connected boating experience. Download the free all-in-one ActiveCaptain app. It provides you with a powerful connection to your Garmin chartplotter, charts, maps and the community. Wherever you are, you can have convenient access to your cartography, activate chart subscriptions, purchase and update maps and charts, plan your trips and access the Garmin Quickdraw™ Contours Community.







# SPECIAL ACTIVECAPTAIN FEATURES

Use the built-in OneChart<sup>™</sup> feature on the ActiveCaptain app to access and wirelessly update your charts from your mobile phone directly to your chartplotter

Receive smart notifications, such as calls and texts, on your chartplotter display when paired with the app

Download software updates and notifications from the app directly to your Garmin devices

Connect to fellow boaters with the ActiveCaptain community for up-to-date feedback on marinas and other points of interest

Make, save and transfer routes and waypoints between the app and chartplotter - with zero button presses1

Easily upload and download the latest Garmin Quickdraw™ Contours content from the community

View and control your chartplotter from your smartphone or tablet<sup>2</sup>

Use with the OnDeck™ remote connectivity system to track, monitor and control up to 5 switches on your boat from virtually anywhere





# **BLUECHART** CHARTS

Worldwide coverage available NAVIONICS

# **BLUECHART®** G3

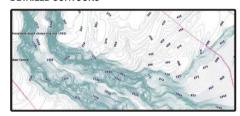
BlueChart g3 coastal charts provide exceptional coverage, clarity and detail with integrated Garmin and Navionics content. The charts also display suggested routes with Auto Guidance1.

#### ADVANCED CHART DETAIL



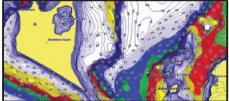
Highly detailed charts with Navionics data help mariners guide their boats in and out of port with confidence.

# **DETAILED CONTOURS**



Up to 1' contours provide a more accurate depiction of bottom structure for improved fishing charts and enhanced detail in swamps, canals and port plans.

#### **DEPTH RANGE SHADING**



Select depth range shading for up to 10 depth ranges

#### **AUTO GUIDANCE**

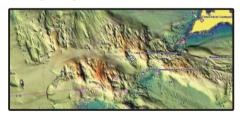


Auto Guidance<sup>1</sup> technology calculates a suggested route to your destination.

# to view your target depth at a glance. **BLUECHART® G3 VISION**

BlueChart q3 Vision includes all the reliability, functionality and integrated Garmin and Navionics® content of BlueChart g3 while adding even features such as high-resolution relief shading to help you along your journeys.

### RELIEF SHADING



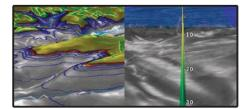
Highly detailed shading combines colour and shadow to provide an easy-to-interpret, clearer view of bottom structure than contour lines alone.

### **AERIAL PHOTOGRAPHY**



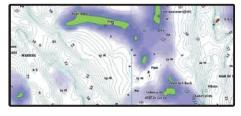
Pictures show exceptional detail of many ports, harbours and marinas. This is ideal when entering unfamiliar areas.

### 3D VIEWS



MarinerEye and FishEye views provide 3D representations of the surrounding area above and below the waterline.

# SHALLOW WATER SHADING




Shallow water shading for a user-defined depth gives a clear picture of shallow waters to avoid.

### HIGH-RESOLUTION SATELLITE IMAGERY



High-resolution satellite imagery overlaid onto navigational charts provides a realistic view of your surroundings.



# **BUILD A COMPLETE ONBOARD SYSTEM**

The Garmin Marine Network and NMEA 2000® network allow you to easily view multiple functions, such as chartplotter, radar, sonar, AIS, on one or more displays. All Garmin Marine Network and NMEA 2000 devices come with an easy plug-and-play setup. The system automatically detects the devices in the network and makes them ready to use.

#### NMEA 2000 CONNECTIVITY

Utilise NMEA 2000 to connect FUSION-Link™ enabled audio systems, AIS, VHF, autopilots, engine data, fuel flow sensors and wind sensors.

### WEATHER (US ONLY)




#### **CAMERA**



### **GARMIN MARINE NETWORK**

Utilise Garmin Marine Network to connect Garmin marine electronics such as sonar, radar, monitoring cameras, video data, and multiple MFDs and chartplotters.


#### RADAR




#### FUSION-LINK



#### SONAR



#### **AUTOPILOT**



#### **ENGINE DATA**



### WIND SENSOR



# CONTROL. EVERYTHING.

### ONEHELM™

Our integrated solution is designed to work with marine products manufactured by third-party companies to bring you the power and convenience of controlling onboard boat systems such as digital switching, lighting, stabilisation and more. It's all in one simple, convenient control center — the screen of your Garmin MFD.









# ONDECK™ SYSTEM

When paired with the ActiveCaptain® app on your smartphone, the OnDeck remote connectivity solution lets you track, monitor and control up to 5 switches on your boat from virtually anywhere. Keep tabs on systems such as battery, shore power, bilge or saltwater pumps and receive alerts if a security sensor is triggered or if your boat is moved from its GPS geofenced area. Get 24/7 peace of mind with OnDeck technology onboard¹.



# GARMIN EMPIRBUS™ DIGITAL INTEGRATIONS

These innovative and intelligent products, solutions and services provide a complete suite of embedded systems, power supply and power distribution, creating the backbone for complete digital control and smart boat features. EmpirBus components connected with Garmin MFDs allow cruisers, sailors and anglers to easily control virtually any device on their vessel – from propulsion to pumps, air conditioning to infotainment. This connectivity enhances situational awareness and helps make time on the water even more enjoyable.





# REMOTE CONNECTIVITY SOLUTIONS

# ONDECK™ SYSTEM

Part no: 010-02134-00

When paired with the ActiveCaptain® app on your smartphone, the OnDeck remote connectivity solution lets you track, monitor and control multiple switches on your boat from virtually anywhere. Keep tabs on systems such as battery, shore power, bilge or saltwater pumps and receive alerts if a security sensor is triggered or if your boat is moved from its GPS geo-fenced area. Get 24/7 peace of mind with OnDeck technology onboard¹.

### TRACK



Be the first to know if a security sensor has been triggered, or if your boat has been moved. The internal GPS sensor updates every 15 or 30 minutes, depending on power status, and will send text alerts<sup>1</sup> if your boat leaves the geofenced area.

# MONITOR



Get updates¹ on your boat's battery status, bilge activity, shore power, temperature changes and more. Set up alarm notifications in the ActiveCaptain® app.

### CONTROL




Control any number of NMEA 2000 latching or momentary switches, including battery chargers, ice makers and more.

#### **ACTIVECAPTAIN APP**



Download the ActiveCaptain app to your compatible smartphone or tablet to manage your vessel. It's where you can set up alarm notifications, take control of your boat and so much more<sup>1</sup>.

#### STORE DATA



Securely collect vessel data with the GTB 10 OnDeck Hub and store it in the cloud for up to 30 days.

#### **ONDECK HUB**



The GTB 10 hub uses 3G/4G coverage.



# **GARMIN BOAT SWITCH**

Get the integrated-boat experience with digital switching that allows you to operate onboard electrical functions right from your compatible GPSMAP® or ECHOMAP™ chartplotter. Control your nav lights, dimmable cabin lights, bilge and livewell pumps, and even your horn. The system installs without special tools and allows you to easily add and name switches on your chartplotter display.



#### ALL-IN-ONE



Replace existing two-element systems — fuse box and switches — for easier control and operation of onboard functions.

#### DIGITAL CONTROL



Get control and protection of up to 20 circuits via your chartplotter rather than a physical button or switch.

#### **ON-OFF SWITCHES**



The toggle outputs operate bilge pump and nondimmable lights, such as nav lights and courtesy lights.

# DIMMABLE OUTPUTS



Press-and-hold dimmers let you set your preferred brightness on board.

#### MOMENTARY OUTPUTS



Control horns and more. Simply press and release for desired length of horn beep.

### MONITOR TANKS



Access built-in tank sender detection and calibration for as many as four tanks, such as fuel, freshwater, graywater, blackwater and livewell.

### LIVEWELL TIMER



A built-in timer turns the pump to cycle the water to keep fish alive — and keep pumps functioning longer.



EmpirBus brings all the power and convenience of advanced home automation to your vessel by allowing you to control and monitor all onboard electronic systems from your Garmin chartplotter or multifunction display: lighting, wipers, entertainment and security systems, air-conditioning, navigation lights and much more. EmpirBus replaces the standard mechanical circuit breakers and switches with state-of-the-art digital power distribution that provides reliable, convenient and easy-to-use operation.

# **ELEGANTLY SEAMLESS**

An EmpirBus digital switching system comprises one or more compact digital distribution control modules (DCM) and master control units (MCU). The DCM supports between 16 and 31 circuits that are customized to meet the exact needs of the equipment being controlled. Each DCM connects to the existing NMEA 2000® network backbone, enabling it to communicate with the other DCMs and Garmin multifunctional displays via a WDU unit on the Garmin Marine Network. This flexible network architecture enables the DCMs to be mounted near the equipment they are controlling, providing a system that is simpler to install and troubleshoot. The MCU is the central processor that drives the system, providing computing power, intelligence and decision making. It talks to the other system components via the network.

# **CREATIVITY UNBOUND**



EmpirBus systems feature fully customizable layouts and graphics that allow for every circuit switch or monitor to be shown in any configuration with a simple drag-and-drop graphic interface builder. Screens can even be personalized by uploading boat images.

# USER INTERFACE FOR COMPATIBLE GARMIN CHARTPLOTTERS







# EMPIRBUS NXT DCM

EmpirBus NXT DCM provides full control of your vessel, from the engine to advanced lighting, dimming and ambience to wiper systems. It has a small footprint and is easy to install and service.

The main DC Power is connected by two M6 studs, stainless steel. In addition there is also a connector for EnOcean antenna. All output channels are electronically protected and feature undercurrent protection as well as soft start / stop and are capable of being electronically dimmed and of driving complex loads such as LED lighting or Windscreen Wipers directly.

To increase output capacity outputs may be paralleled and to simplify installations both High Side and Low Side switching is possible.



With multiple input capabilities and ranges the DCM is an extremely versatile and cost effective means to interface signals to the system and when combined with the powerful NXT software complex monitoring and control systems are easily realized in practice.

# **EMPIRBUS CONNECT 50**

EmpirBus Connect 50 is a more compact version of the NXT DCM, designed for smaller or less complex installations. It includes the durability and competence of the NXT DCM and delivers outstanding cost/channel ratio without sacrificing important functionality.

The outputs have been fitted with high accuracy current feedback that enables real time readout of the current consumption per channel. A new design of the NMEA connection provides galvanically isolated connection, without the need for a powered NMEA bus. The power consumption from the NMEA bus is ZERO for the Connect 50!

The Connect 50 comes as standard with 11 input channels and 20 output channels. As an option it can be equipped with ports



for additional galvanic isolated CAN and serial interface. In addition there is also an option to fit the Connect 50 with WiFi for wireless control and connectivity.

Reverse polarity on two channels to control of tables, windows, hatches etc. is supplied as standard as well as capability of controlling and synchronizing window wipers.

# EMPIRBUS NXT MASTER CONTROL UNIT (MCU)

The NXT Master Control Unit is an essential component of a NXT installation and provides multiple functions. It is the central processor that drives the system, provides the computing power, intelligence and decision making. In addition there are various interfaces for connection to external devices.

The EmpirBusTM MCU v2 is an essential component of a larger installation providing multiple functions. It is the central processor that drives the system, provides the computing power, intelligence and decision making. In addition there are various interfaces for connection to external devices. The new MCU v2 boosts 2 auxiliary CAN-ports and 2 RS485 ports that are all galvanically isolated and opens up for more 3rd party integrations in parallel. The MCU v2 also provides extended memory and improved processing capabilities for supporting even larger and more complex installations.



# TD 50 MARINE INSTRUMENT

The TD50 is a 5" touchscreen display intended for use as a secondary EmpirBus digital switching unit. EmpirBus allows you to control onboard electrical and electronic systems like lighting, air-conditioning, navigation lights, wipers, horns, entertainment systems, security systems and much more. The TD50 has configurable backlight and language capabilities. Its software can be updated by MFD or ethernet Garmin card reader.



# **EMPIRBUS WEB DISPLAY UNIT (WDU V2)**

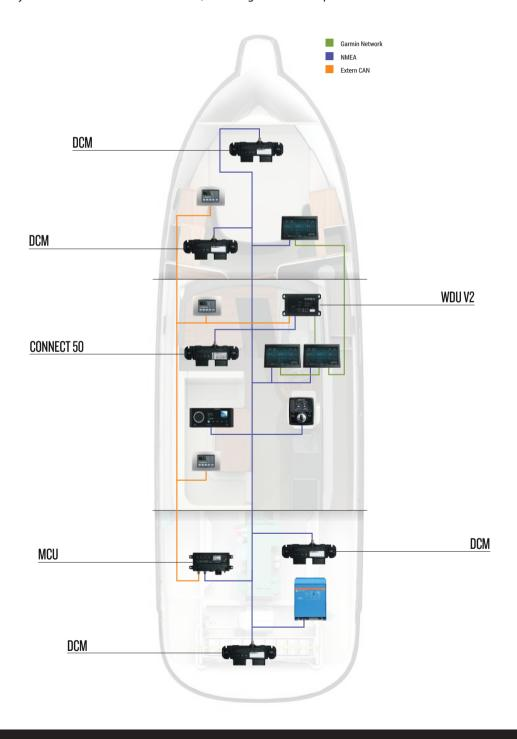
The EmpirBus Web Display (WDU) unit is a webserver unit to distribute customized graphics to any HTML5-supporting device. The WDU allows any EmpirBus system to be controlled and monitored by a user interface fully optimised for its purpose.

The WDU is an EmpirBus system add-on to enable control from HTML5-supporting devices and software. NMEA2000 connected to EmpirBus system and Ethernet (RJ45 sealed) for HTML5 distribution. HTML5 pages and apps can be graphically configured without limitations and work seamlessly with the EmpirBus software.



# SYSTEM CONFIGURATION

Control all electronic and electrical systems from a compatible Garmin display, replacing standard mechanical circuit breakers and switches with a state-of-the-art digital power distribution. Simple, easy to use, cost-effective and with seamless, reliable operation, EmpirBus digital switching makes a perfect solution to centralize all controls. Enjoy full control of your boat along with marine specific monitoring solutions like battery levels, lighting, trim controls, temperature, tank monitoring and more. The EmpirBus interface can be easily customized for each boat model, resulting in intuitive operation.







## FUSION® MARINE ENTERTAINMENT

## THE FUTURE WITH FUSION

Fusion, a Garmin brand, is passionate about enhancing your time on the water. Founded on New Zealand's trademark "Kiwi" determination, ingenuity and passion for life on the water, our first-hand experience with the ocean and great outdoors has provided a solid understanding of what it really takes to be a successful marine entertainment manufacturer. It is this experience and passion that is at the core of everything we do. Our drive to continually innovate has seen the delivery of many industry- and world-first, award-winning and customer-centric products that have set a new benchmark for marine audio entertainment. A commitment to innovation, quality and brilliant audio on the water — it's what we do best.



















#### TRUE-MARINE™ DESIGN



Fusion True-Marine products are designed and engineered by Fusion specifically for the marine environment. True-Marine products are subjected to rigorous environmental testing under harsh marine conditions to surpass industry guidelines of marine electronics. All Fusion True-Marine products are backed by Fusion's 3 year, industry leading warranty to last season after season on your boat.

#### MULTI-ZONE™ TECHNOLOGY



Fusion introduced Multi-Zone technology to the marine industry more than 10 years ago, giving you the freedom to independently control the music in up to four separate zones on board. Adjust the balance, subwoofer and volume levels, with each zone able to be named for quick zone identification, providing a simple, quick and easy way to control the audio in each zone of your boat.

#### FUSION DSP



The power of Fusion DSP enables the optimization of your audio system in each zone on board, providing customized listening in any environment. Every step of the audio chain is calculated and optimised by our engineers to deliver a technically superior listening experience — without the need for you to have the technical understanding. From the kick drum to your eardrum, Fusion DSP ensures you enjoy your music in the quality the musicians intended.

#### THE WORLD'S FIRST WI-FI® STEREOS



Wi-Fi audio streaming provides highquality audio streaming with a faster data transfer rate in comparison with BLUETOOTH® wireless technology. Seamless Apple AirPlay® 2 streaming is now available over Wi-Fi from a compatible Apple® device to the Apollo™ Series\* stereos, enabling you to stream your music to multiple Apollo units on the same network.

### FUSION-LINK"



Fusion-Link makes control of your on-water entertainment simple, convenient and easier than ever. Quickly find your favorite song, tune in to the sports or turn up the volume, all from your partnered multifunction display (MFD) with Fusion-Link over NMEA 2000®.

Download the free Fusion-Link app to bring wireless audio control to the palm of your hand, via BLUETOOTH wireless technology or Wi-Fi with your compatible device. Enjoy wireless audio control with your compatible device and the Fusion-Link app, or right from your wrist with your compatible Garmin watch and the free Fusion-Link Lite app.



## THE SUM OF AUDIO INNOVATION

## **APOLLO™ SERIES**

Enhance your time on the water with world-class Apollo Series marine audio entertainment products. These premium stereos feature a modern design aesthetic with robust, cutting-edge sound technology tailored to the marine environment. The result: clear, dynamic sound reproduction that sets a new industry benchmark in on-water listening enjoyment.

#### MS-RA770





The Apollo RA770 is the world's most-awarded marine stereo. It features a 4.3" touchscreen display with Fusion® DSP, built-in Wi-Fi® with Apple® AirPlay" 2, PartyBus™-Network technology, over-the-air software updates and Multi-Zone™ technology in four zones. It also has Fusion-Link™ control and

an IPX6 and IPX7 water resistant front face with True-Marine™ design.

#### MS-RA670



The Apollo RA670 reembodies award-winning innovation in a more compact form factor. Key features include a 2.7" optically bonded colour LCD, Fusion DSP, Multi-Zone technology in three zones and Fusion-Link control. When connected to a Wi-Fi network, you have the additional features of Apple AirPlay 2\*, over-the-air software updates\* and PartyBus-Network technology\*.

#### MS-WB675



The Apollo WB675 marine hideaway stereo is designed to save dash space at the helm while offering superior quality audio on board. It offers Multi-Zone™ Technology that controls up to four separate audio zones on your boat. Key features include Fusion® DSP, enhanced PartyBus-Network™ capabilities, Wi-Fi audio streaming with Apple AirPlay 2', over-the-air software updates¹ and the ability to control your music from a compatible MFD, smart device or Garmin watch.

#### MS-SRX400



A perfect companion to the Apollo RA770, the compact Apollo SRX400 zone stereo features a 2.7" optically bonded colour LCD, Fusion DSP, built-in Wi-Fi with Apple AirPlay 2, PartyBus-Network technology and over-the-air software updates for a superior audio experience.



## QUALITY, CONVENIENCE, BEST IN CLASS. THE ONLY MARINE STEREOS WITH Apple AirPlay 2.

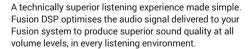


The world's first marine stereo series to bring you seamless high-quality audio streaming from a music app via Apple AirPlay 2\* over Wi-Fi from a compatible Apple device. With Apple AirPlay 2, you can stream the same audio to every compatible Apollo stereo connected to the same network, and enjoy high-quality audio synchronised across the entire boat with volume control individually or globally.

### THE INDUSTRY AWARD-WINNING FEATURES OF THE APOLLO SERIES



## FUSION DIGITAL SIGNAL PROCESSING





## THE WORLD'S FIRST MARINE WI-FI STEREO

Enjoy the clarity and premium quality of Wi-Fi audio streaming in a world-first for marine stereos, including the convenience of Apple AirPlay 2 and UPnP, with faster data transfer rate and increased connectivity range in comparison with BLUETOOTH® audio streaming.



### OVER-THE-AIR SOFTWARE UPDATES

Over-the-air software updates are now available from your compatible device via the free Fusion-Link app, making the Apollo Series intelligently simple and always up to date.



### PARTYBUS - FUSION PARTYBUS-NETWORK

Engineered for those who value the freedom to play what they want, where they want, Fusion PartyBus-Network is the audio distribution system of the future. We have introduced a new intuitive user experience for the Apollo Series, allowing you to seamlessly navigate and control your entire boat's audio network.

Key functionalities include:

- Stereo grouping play the same synchronised audio source across grouped stereos.
- Volume control individual or group volume control.
- Power options turn on or off any Apollo Series stereo on the PartyBus-Network from another Apollo Series stereo or remote.
- Home zone easy access to control where the stereo is installed.

## FUSION® MARINE ENTERTAINMENT

## APOLLO AMPLIFIERS



Fusion Apollo amplifiers are the difference between hearing the music and feeling it. They are efficient, easy-to-install and work with your compatible Fusion stereo system¹. With multichannel versions capable of producing an impressive 150-watt RMS per channel — and monoblock units outputting up to 650 watts RMS powering a subwoofer — these Apollo amplifiers deliver a crisp, clean, technically superior marine audio experience. The compact zone amplifier provides audio zone expansion for high-quality sound in more areas on your boat. They all use less power, so you can listen to music longer with less drain on your battery. Plus, the Easy Tune feature² automatically regulates audio settings for the best sound quality without manual adjustments.

Available in: Monoblock | 4 Channel | 6 Channel | 8 Channel | Zone Amplifier

#### **FUSION WAKE TOWER SPEAKERS**



Join the party, whether you're on the boat or behind it. Fusion wake tower speakers are designed to deliver crystal-clear, high-quality audio at any volume level — plus full-spectrum LED lighting to match your music and add the ideal visual ambience to your on-water entertainment experience. The speakers' acoustic properties have been specifically optimised for wake boat applications. Speakers are offered in a range of sizes, and they're built True-Marine™ tough to last season after season in harsh marine environments. A selection of accessory mounting brackets (sold separately) makes for easy installation and versatility on board.

Signature Series 3i available in: 6.5" | 8.8"

XS Series available in: 6.5"

#### SIGNATURE SERIES 3i SPEAKERS



Bring on the elements. The Signature Series 3i speakers deliver crystalclear audio and withstand harsh marine conditions like never before. New water-resistant connectors make installation easy and provide superior protection against the elements, season after season. CURV® Cone composite fiber technology produces greater sound definition at higher volumes. And CRGBW LED lighting (sports-style with LED models only) adds both Cool White and Warm White to the standard RGB LEDs, providing an unprecedented spectrum of colours to illuminate your boat and match your music for an unparalleled on-water entertainment experience.

Available in: 6.5" | 7.7" | 8.8"

#### SIGNATURE SERIES 3i SUBWOOFERS



Bring the thunder. The Signature Series 3i subwoofers deliver the drama with the premium low frequencies to enhance your listening experience. With new water-resistant connectors and a redesigned grille, these subwoofers are made for life on the water, just like you.

Available in: 10" | 12"

#### SIGNATURE SERIES AMPLIFIERS



The Signature Series range is made up of 5 premium, efficient and powerful amplifiers — monoblock, 4-channel, 5-channel, 6-channel and 8-channel, all designed to take your boating experience to the next level. A 24-volt, 6-channel amplifier is also available for boats operating on 24-volt electrical systems.

#### Available in:

Monoblock | 4 Channel | 5 Channel | 6 Channel | 24 Volt 6 Channel | 8 Channel

## FUSION® MARINE ENTERTAINMENT

### XS SERIES MARINE SPEAKERS



Enjoy high-performance acoustics on the water season after season with the XS Series speakers. Continuing to set the benchmark for marine audio entertainment, these full-range speakers bring you trademark quality audio reproduction from Fusion, enhanced marine aesthetics and RGB LED lighting, all at a midrange price point.

Available in: 4" | 6.5" | 7.7"

## FM SERIES MARINE SPEAKERS



The FM Series marine speakers are engineered to deliver quality acoustics to your boat in a sleek and minimalistic aesthetic to meet the latest boat design trends. The FM Series is designed to be flush mounted with a mounting profile no thicker than 2.5mm [3/32"], for a near flat finish.

Available in: 6.5" | 7.7"

## THE BENCHMARK FOR MARINE ENTERTAINMENT

#### MS-RA210



The MS-RA210 is a powerful compact marine stereo featuring Fusion's new-look design aesthetics and DSP for an optimised audio entertainment experience. With a brilliant 2.7" optically bonded, full-colour LCD, Fusion-Link™ control, and IPX6 and IPX7 rated from the front face, the MS-RA210 is a sleek addition to your boat.

#### MS-RA60



The new MS-RA60 is the most economical marine stereo from Fusion yet, featuring modern aesthetics, Multi-Zone™ technology in two zones and advanced connectivity options in a compact form factor. It features a perimeter bonded, anti-fogging LCD is integrated into the IPX6 and IPX7 water-resistant black front

## REMOTE AUDIO CONTROLS

#### APOLLO™ ERX400 WIRED REMOTE



Sleek, compact and easy to install, the Apollo ERX400 wired remote control adds intuitive and integrated audio control to any zone on board your boat. It features a 2.7" optically bonded colour LCD. And connecting a single proprietary Ethernet cable to an Apollo Series network or individual stereo makes installation a breeze.

#### ANT-ENABLED ARX REMOTE




Retrofit your Fusion ANT-enabled system with the MS-ARX70 ANT remote to enjoy the convenience of wireless audio control from anywhere around your boat. Rated both IPX6 and IPX7 water resistant, the remote is perfect for the swim platform, bow, transom or anywhere you want quick access to audio adjustments.

#### CRGBW WIRELESS REMOTE CONTROL



Enjoy full control of the illumination options and functions of your Fusion CRGBW speakers and subwoofers with the CRGBW wireless remote control. Control the colour using the intuitive colour select wheel and also adjust the brightness, light mode (static or dynamic) and speed with the press of a hutton





## GPSMAP 9000 MFD SERIES











010-02673-00 | 9019

010-02674-00 | 9022

010-02675-00 | 9024

010-02676-00 | 9027

Designed for captains who demand the best, the large-format GPSMAP 9000 series is the industry's first integrated 4K-resolution, inplane switching (IPS) touchscreen chartplotter. Featuring edge-to-edge clarity, premium materials, wide viewing angles and processing power that is 7 times faster than previous generation glass helms, these multifunction displays are offered in sizes ranging from 19" to a big-as-they-come 27" format. High-speed network processing gives you a wide range of connectivity options, making it easy to link your compatible MFDs, cameras, sonars and more on the Garmin BlueNet™ network. Enjoy high-quality entertainment with multimedia streaming and seamless video integration. Plus, you can also use spoken commands to control your helm with your compatible headset. For navigation, the GPSMAP 9000 displays support Garmin Navionics+ and premuim Garmin Navionics Vision+ charts.




### HIGH-PERFORMANCE PROCESSOR

### GIGABYTE SPEEDS ON GARMIN BLUENET™ NETWORK

### VIDEO INTEGRATION CAPABILITIES




#### GARMIN NAVIONICS+ CHARTS



Highly detailed charts and maps featuring Navionics® data and Auto Guidance+ technology¹.

#### SONAR SUPPORT



Supports full range of Garmin traditional, UHD scanning and Live Sonar systems.

### NMEA $2000^\circ$ and NMEA 0183 Networks



Connect with autopilots, engine data, the Fusion® Audio system and other compatible marine sensors and ecosystems.

#### DIGITAL SWITCHING



Nearly all your boat system controls are available right at your fingertips.

- Premium, large-format 4K IPS touchscreen displays offer wide viewing angles, superior clarity and sunlight readability even with polarised sunglasses
- Processing power is 7 times faster than previous generations for superior performance on your luxury screen
- Build extensive networks with reliable connectivity and gigabyte speeds on the proprietary Garmin BlueNet™ network
- Enjoy high-quality entertainment with video integration capabilities with HDCP distribution
- See fish like never before. Hook up to any of our scanning, traditional or Live Sonar modules to view targets on the 4k display (transducers and blackboxes sold separately)
- Navigate with Garmin Navionics+(tm) charts or Garmin Navionics Vision+(tm) charts with premium features such as high-resolution relief shading

- Get your precise location with multi-band GPS and heading accuracy even at slow speeds with the included GPS 24xd position receiver and antenna
- OneHelm™ and EmpirBus™ bring full control of all your onboard boat systems, such as lighting, propulsion, pumps, air conditioning and infotainment to your MFD screen
- Connect your compatible Garmin devices with integrated BLUETOOTH® and ANT® technologies; use spoken commands to control the chartplotter with your compatible headset
- Built-in Wi-Fi® pairs with free ActiveCaptain™ app for access to OneChart™ downloads, smart notifications², software updates, Garmin Quickdraw™ Community data and more

# GPSMAP® 8400 CHARTPLOTTER SERIES









010-02092-00 | GPSMAP 8412 010-02092-02 | GPSMAP 8412xsv



010-02093-00 | GPSMAP 8416 010-02093-02 | GPSMAP 8416xsv

Chartplotter and chartplotter/sonar combos featuring full HD in-plane switching (IPS) touchscreen displays for wider viewing angles, superior clarity and sunlight readability, even with polarised sunglasses. GPSMAP 8400 series are compatible with Garmin Navionics+™ and Garmin Navionics Vision+™ cartography.



HIGH RESOLUTION, IPS TOUCHSCREEN DISPLAY


HIGH PERFORMANCE PROCESSOR

FULLY NETWORKABLE

XSV MODELS INCLUDE BUILT-IN SUPPORT FOR THE FULL SUITE OF GARMIN SONAR OPTIONS

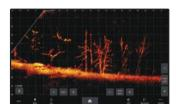


### **ULTRA HIGH-DEFINITION SONAR**



Built-in support for the Ultra High Definition Scanning sonar system, no black box needed.

LIVESCOPE™




Supports all LiveScope sonar, including the LiveScope Plus and LiveScope XR system.

#### GARMIN NAVIONICS+ AND GARMIN NAVIONICS VISION+ CARTOGRAPHY



Highly detailed maps and cartography featuring Navionics data and Auto Guidance+ technology<sup>1</sup>.

#### **GMR FANTOM RADAR**



Supports Fantom™ radar with MotionScope™ technology.

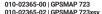
- Full HD IPS touchscreen display for wider viewing angles, superior clarity and sunlight readability even with polarised sunglasses
- Built-in support for the full suite of Garmin sonar capabilities: CHIRP traditional, ClearVü and SideVü scanning sonars, Ultra-High Definition scanning sonar (no black box needed), the LiveScope systems, and the full line of Panoptix sonars (transducers sold separately)
- Adds a stunning appearance with ability to install multiple displays either flat mounted edge-to-edge to create a sleek glass helm look or mounted flush
- Fully NMEA 2000® and Garmin Marine Network capable to easily build your marine system, from sonar, radar and autopilots to instruments, cameras and multimedia
- Bluetooth, ANT, Wi-Fi<sup>®</sup> connectivity for quatix 6, VIRB 360, gWind Wireless 2 and more

- OneHelm™ and EmpirBus bring full control of all your onboard boat systems, such as digital switching, lighting, propulsion, pumps, air conditioning and infotainment, to your MFD screen
- SmartMode™ station controls enable presets for one-touch access to docking, cruising, fishing, anchoring and more
- Built-in SailAssist provides data, displays and pre-race guidance needed to gain a competitive edge
- Use built-in Wi-Fi® to pair with the free ActiveCaptain™ app for access to OneChart™, smart notifications², Garmin Quickdraw™ Community data and more
- Watch your favorite entertainment while on the water! Connect HDMI and composite video for full integration with your PC or phone

# **GPSMAP® X3 SERIES**









10-02366-00 | GPSMAP 923



010-02367-00 | GPSMAP 1223

Boasting more pixels and processing power than previous-generation GPSMAP devices, these fast, responsive touchscreen units offer seamless network integration and support for traditional and scanning sonar capabilities¹, J1939 engine connectivity, OneHelm™ digital switching and more. GPSMAP x3 series are compatible with Garmin Navionics+™ and Garmin Navionics Vision+™ cartography.

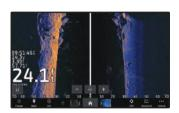


ONEHELM™ DIGITAL SWITCHING CAPABILITIES COMPATIBLE WITH GARMIN NAVIONICS+ AND GARMIN NAVIONICS VISION+ CARTOGRAPHY, BOTH FEATURING NAVIONICS DATAN AND AUTO GUIDANCE+<sup>2</sup>

XSV MODELS INCLUDE BUILT-IN SUPPORT FOR THE FULL SUITE OF GARMIN SONAR OPTIONS




#### ULTRA HIGH-DEFINITION SONAR



Offers built-in support for the Ultra High-Definition scanning sonar system; no black box needed.

#### LIVESCOPE™



Supports all LiveScope sonar, including the LiveScope Plus and LiveScope XR system.

#### GARMIN NAVIONICS+ AND GARMIN NAVIONICS VISION+ CARTOGRAPHY



Highly detailed maps and cartography featuring Navionics® data and Auto Guidance+ technology<sup>2</sup>.

#### NMEA 2000® AND NMEA 0183 NETWORKS



Connect to autopilots, digital switching, weather, your Fusion-Link™ audio system, media, VHF, AIS and more from one screen.

- Bright, easy-to-use, sunlight-readable displays have more pixels than previousgeneration GPSMAP touchscreens for ultra-sharp visibility from any angle
- Slimline display borders, edge-to-edge glass and reduced unit footprint make for easy retrofit in a wider range of dash configurations
- Easily build your marine system from compatible sonar and autopilots to compatible radar, cameras and multimedia — using NMEA 2000® and NMEA 0183 network connectivity and the Garmin Marine Network
- Use the exclusive OneHelm™ feature to connect to many third-party devices for full control of your boat on your chartplotter screen
- Use built-in Wi-Fi® networking to pair with the free ActiveCaptain® app³ for access to OneChart™, smart notifications, software updates and more
- Integrated ANT® technology support for use with your compatible quatix® marine smartwatches, gWind™ Wireless 2 transducer, GNX™ Wind marine instrument and wireless remote controls
- Built-in Garmin SailAssist™ features, including laylines, race features, set and drift, wind data and more
- Compatible with Force™ trolling motor for full control of the motor from the chartplotter screen, plus the ability to route to waypoints, follow tracks and more

# **GPSMAP**° 1022/1222 SERIES







010-01740-00 | GPSMAP 1022 010-01740-02 | GPSMAP 1022xsv

010-01741-00 | GPSMAP 1222 010-01741-02 | GPSMAP 1222xsv

All-in-one networking chartplotter/sonar combos with large, bright screen coupled with a quick and easy-to-use keypad interface with user-programmable keys and a multifunction control knob. Built-in single channel CHIRP sonar, CHIRP ClearVü and CHIRP SideVü scanning sonar and LiveScope™ support. GPSMAP 1022/1222 series are compatible with Garmin Navionics+™ and Garmin Navionics Vision+™ cartography.




KEYED INTERFACE WITH MULTIFUNCTION CONTROL KNOB

#### FULLY NETWORKABLE

XSV MODELS INCLUDE BUILT-IN CHIRP TRADITIONAL, CLEARVÜ AND SIDEVÜ SCANNING SONAR

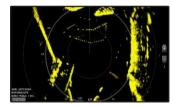


#### **BUILT-IN SONAR**



All feature incredibly clear CHIRP Traditional sonar.

#### **FANTOM RADAR**



Supports Fantom™ radar with MotionScope™ technology.

#### GARMIN NAVIONICS+ AND GARMIN NAVIONICS VISION+ CARTOGRAPHY



Highly detailed maps and cartography featuring Navionics data and Auto Guidance+ technology<sup>1</sup>.

#### LIVESCOPE



Supports all LiveScope sonar, including the LiveScope Plus and LiveScope XR system.

- Features a bright screen coupled with a quick and easy-to-use keypad interface with user-programmable keys and a multifunction control knob
- Built-in Garmin single-channel CHIRP traditional sonar, 1 kW CHIRP ClearVü and CHIRP SideVü scanning sonar (xsv models)
- Support all compatible Garmin sonar options plus black box sonar systems;
   view multiple sources simultaneously
- Force Trolling Motor Compatible

- Network compatible connectivity includes Wi-Fi®, ANT® technology, Ethernet ports, NMEA 2000, HDMI and USB ports, FUSION-Link integration
- Built-in Garmin SailAssist™ feature provides data, displays and prerace guidance needed to gain a competitive edge
- ActiveCaptain<sup>®</sup> application support

## **ECHOMAP ULTRA SERIES**







010-02111-00 | ECHOMAP Ultra 102sv w/o xdcr 010-02526-01 | ECHOMAP Ultra 102sv w/ GT56

010-02113-00 | ECHOMAP Ultra 122sv w/o xdcr 010-02528-01 | ECHOMAP Ultra 122sv w/ GT56

All the fishing tools are built-in. Chartplotter/sonar combos with keyed-assist touchscreen displays. Built-in CHIRP traditional and Ultra High-Definition ClearVü and SideVü scanning sonar¹. Supports our full line of LiveScope sonars. Compatible with Garmin Navionics+™ and Garmin Navionics Vision+™ cartography².



BUILT-IN CHIRP TRADITIONAL AND ULTRA HIGH-DEFINITION, CLEARVÜ AND SIDEVÜ SCANNING SONAR COMPATIBLE WITH GARMIN NAVIONICS+ AND GARMIN NAVIONICS VISION+ CARTOGRAPHY, BOTH FEATURING NAVIONICS DATAN AND AUTO GUIDANCE+

SHARE SONAR, CHARTS, WAYPOINTS AND ROUTES<sup>3</sup>

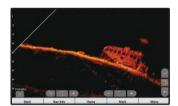


#### **ULTRA HIGH-DEFINITION SONAR**



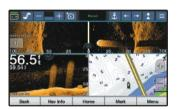
Built-in support for the Ultra High-Definition scanning sonar system, no black box needed.

#### LIVESCOPE™



Supports all LiveScope sonar, including the LiveScope Plus and LiveScope XR system.

#### FORCE™ TROLLING MOTOR COMPATIBLE



Get full control of the motor from the screen, plus the ability to route to waypoints, follow tracks and more.

#### GARMIN NAVIONICS+ AND GARMIN NAVIONICS VISION+ CARTOGRAPHY



Highly detailed maps and cartography featuring Navionics® data.

- Built-in Quickdraw Contours mapping software instantly creates personalized fishing maps on-screen with 1' contours as you fish
- Built-in Wi-Fi® connectivity pairs with free ActiveCaptain® app for access to OneChart™ to purchase and download new charts; also receive smart notifications software updates, Garmin Quickdraw™ Community data and more
- Network capable with NMEA 2000<sup>®</sup> connectivity and support for heading sensors, autopilots, digital switching and FUSION-Link™ audio system and more
- · Quick-disconnect bail mount

## ECHOMAP" UHD2 CV SERIES





010-02592-60 | ECHOMAP UHD2



010-02596-60 | ECHOMAP UHD2

Fish like a local with these easy-to-use 5" and 7" keyed chartplotter/sonar combos. Get clear, high-contrast views below your boat with Garmin traditional and ClearVü scanning sonars¹. Know the waters you're in with preloaded Garmin Navionics+™ cartography for the UK, Ireland & NW coast of mainland Europe.




BUILT-IN CHIRP TRADITIONAL AND CLEARVÜ SCANNING SONAR PRELOADED WITH UK, IRELAND AND NW COAST OF MAINLAND EUROPE. COMPATIBLE WITH NAVIONICS VISION+ CARTOGRAPHY

SHARE SONAR, WAYPOINTS AND ROUTES WITH OTHER ECHOMAP DEVICES

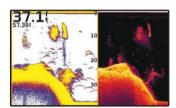


#### SONAR SUPPORT



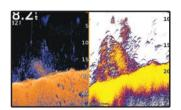
With crisp, clear traditional sonar and brilliant ClearVü sonar, the fish will have nowhere to hide.

#### **VIVID COLOUR PALETTES**



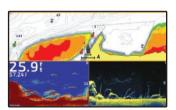
High-contrast vivid scanning sonar colour ever to distinguish targets and structure.

#### BUNDLE YOUR TRANSDUCER



Your ECHOMAP UHD2 device supports a variety of Garmin transducers for two types of sonar. Garmin traditional and ClearVü scanning sonar.

#### WIRELESS NETWORKING



If you have another compatible ECHOMAP UHD2 chartplotter on your boat, the models can wirelessly share information such as sonar, waypoints and routes — with them.

- Use built-in Wi-Fi® networking to pair with the free ActiveCaptain® app for access to OneChart™, smart notifications, software updates and more²
- Support for Garmin Navionics+ and Garmin Navionics Vision+ marine cartography

# ECHOMAP" UHD2 SV SERIES











010-02682-10 | ECHOMAP UHD2 65sv w/o xdcr

010-02686-10 | ECHOMAP UHD2 75sv w/o xdcr

010-02690-10 | ECHOMAP UHD2 95sv w/o xdc

These 6", 7" and 9" touchscreen chartplotter/sonar combos with keyed assist include or support transducers for Ultra High Definition ClearVü and SideVü scanning sonar plus Garmin CHIRP traditional sonar. They're also compatible with LiveScope<sup>™</sup> live scanning sonar. Know the waters you're in with preloaded Garmin Navionics+ cartography for the UK, Ireland & NW coast or mainland Europe.



**BUILT-IN CHIRP TRADITIONAL AND** ULTRA HIGH-DEFINITION CLEARVÜ AND SIDEVÜ SCANNING SONAR

WIRELESSLY SHARE SONAR. WAYPOINTS, MAPS, AND ROUTES WITH ANOTHER UHD2 CHARTPLOTTER

NMEA 2000® AND NMEA 0183 NETWORK SUPPORT FOR **AUTOPILOT AND ENGINE DATA** 

PRELOADED WITH UK. IRELAND AND NW COAST OF MAINLAND EUROPE, COMPATIBLE WITH GARMIN NAVIONICS VISION+ CARTOGRAPHY



#### **ULTRA HIGH-DEFINITION SONAR**



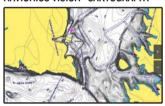
Built-in support for the Ultra High-Definition scanning sonar system, no black box needed.

#### LIVESCOPE™



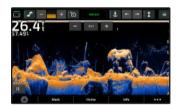
Features built-in support for LiveScope system sonar and the full line of live sonar products (optional transducers sold separately).

#### GARMIN NAVIONICS+ AND GARMIN NAVIONICS VISION+ CARTOGRAPHY



Highly detailed maps and cartography featuring Navionics® data.

#### FORCE™ TROLLING MOTOR COMPATIBLE



Get full control of the motor from the screen, plus the ability to route to waypoints, follow tracks and more.

- Quick-release bail mount for fast and easy mobility
- Built-in Wi-Fi® connectivity pairs with the free all-in-one mobile app on your compatible smartphone for access to the OneChart™ feature, smart notifications, software updates, Garmin Quickdraw™ Community data and more
- Your ECHOMAP UHD2 device supports a variety of Garmin transducers Including GT24UHD, GT54UHD & GT56UHD transducers to provide Ultra-High Definition scanning sonar
- High-contrast vivid scanning sonar colour palettes make it easier than ever to distinguish targets and structure
- With crisp, clear traditional sonar and brilliant ClearVü and SideVü scanning sonars, the fish will have nowhere to hide. Your ECHOMAP UHD2 also supports LiveScope™ live-scanning sonar

## ECHOMAP PLUS 45CV





010-01887-10 | ECHOMAP Plus 45cv w/o xdcr

This compact combo has lots of built-in benefits. Easy-to-install and even easier to use, it has a bright 4.3" display that is easy to read on a sunny day on the water. It features built-in support for Garmin CHIRP traditional sonar that delivers remarkable target separation and CHIRP ClearVü™ scanning sonar for nearly photographic images of what's below the boat. Preloaded with Bluechart g3 for the UK, Ireland and NW Mainland Europe. Compatible with Bluechart G3 Vision¹.



SUNLIGHT-READABLE DISPLAY

BUILT-IN CHIRP TRADITIONAL AND CLEARVÜ SCANNING SONAR

PRELOADED WITH UK, IRELAND AND NW MAINLAND EUROPE CHARTS

BUILT-IN QUICKDRAW CONTOURS



#### **BUILT-IN SONAR**



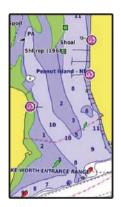
All feature incredibly real CHIRP traditional and scanning sonar.

#### QUICKDRAW CONTOURS MAPPING




Create and store maps as you fish with 1' contours for up to 2 million acres.

#### **BLUECHART G3 CHARTS**




Highly detailed coastal charts featuring Navionics data.

#### COMBO SCREEN



View both traditional CHIRP and CHIRP ClearVü at the same time.

- Bright, sunlight-readable 4.3" combo
- Built-in support for Garmin CHIRP traditional sonar plus CHIRP ClearVü™ scanning sonar (transducer sold separately)
- Preloaded UK, Ireland and NW Mainland Europe Charts basemap; compatible with premium BlueChart® g3 Vision coastal charts with integrated Navionics® data and Auto Guidance¹ technology
- Built-in Quickdraw Contours mapping software instantly creates personalized fishing maps on-screen with 1' contours as you fish
- Share waypoints and routes with other ECHOMAP  $^{\scriptscriptstyle{\text{TM}}}$  or STRIKER  $^{\scriptscriptstyle{\text{TM}}}$  units





## FORCE TROLLING MOTOR SERIES

Move your fishing to a higher level with force. The Force trolling motor is the most powerful and most efficient 57" freshwater trolling motor available1. Wireless chartplotter connectivity provides navigation, autopilot and anchor lock features. Use the precise anchor lock to hold your boat in the same location while you fish. Force includes a convenient wireless foot pedal that provides instant control and responsiveness yet feels and steers like a cable-steered pedal. See more fish and structure clearly with integrated Ultra High-Definition scanning sonar. It also includes a handheld remote control with a built-in sunlight-readable display. The remote gives you complete control of the trolling motor and simple point-and-go gesture steering.

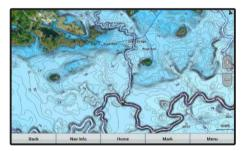
You get the best of all three. The powerful Force trolling motor has the power to move you from spot to spot more quickly and stand up better to winds and currents. Even with all that power, it is also the most efficient trolling motor available so you can count on it to fish all day. And it is still whisper quiet. Its high-efficiency brushless motor operates at either 36 V or 24 V. When running at 24 V, it delivers comparable thrust to our competitors' 36 V motors. The most powerful, most efficient and quiet trolling motor — it's everything you could want in a trolling motor.

Force Trolling Motor 50" - Part no. 010-02024-00 Force Trolling Motor 57" - Part no. 010-02025-00

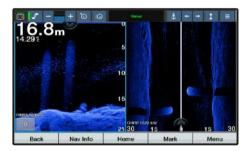




## CHARTPLOTTER INTEGRATION



Simple integration with your Garmin chartplotter via a wireless connection makes using the built-in autopilot easy.
Create routes to your favorite waypoint, and follow tracks while you fish.




The Force trolling motor comes with an integrated transducer with CHIRP traditional and Ultra High-Definition ClearVü and SideVü scanning sonars with imperceptible sonar noise interference.

## ADDITIONAL SERIES FEATURES

- Includes the power you need to counter winds and currents with the efficiency to fish all day
- Wireless chartplotter integration and built-in autopilot get you to fish, along with anchor lock to stay on them
- Wireless foot pedal provides instant control and responsiveness; feels and steers like a cable-steered pedal
- Includes integrated CHIRP traditional and Ultra High-Definition ClearVü and SideVü scanning sonars with imperceptible sonar noise interference

GARMIN

 Floating remote control gives you full control of the trolling motor and simple point-and-go gesture steering





## **WIRELESS FOOT PEDAL**

Part no.: 010-12834-00

Enjoy the convenience of a wireless foot pedal. It provides instant control and responsiveness yet feels and steers just like a cable-steered pedal. It operates wirelessly using AA batteries, or — if you prefer — it can be hardwire installed.

## REMOTE CONTROL

Part no.: 010-12833-00

The included handheld remote control with a sunlight-readable, transflective display offers total control of the trolling motor from anywhere on your boat along with unique point-and-go gesture steering capabilities. There are also user-programmable keys on the remote, which you can use for control of your chartplotter. No need to worry if the remote takes a trip overboard, because it's water-resistant, and it floats.



## FORCE KRAKEN TROLLING MOTOR

With its extended shaft lengths, pivot-style mount and top-rated 100 lbs of thrust (in compliance with ISO standard 13342), Force Kraken is a powerful new addition to the Garmin trolling motor lineup. Designed for deep V hulls and deck configurations where bow space is limited, the Force Kraken gives you the power you need for boat manoeuvrability in high winds or strong current — plus the run-time efficiency to stay out on the water longer. Get a clear view of what's below your boat with the available GT56 transducer¹. Then, once you've found the spot, stay put with our most precise anchor lock technology.

### MORE FEATURES, MORE FLEXIBILITY

LiveScope™ live sonar (sold separately) is easy to add, thanks to the ability to run the cable through the trolling motor shaft. The sturdy pivot-style mount frees up space on the deck, and the 63″, 75″ and 90″ shaft lengths accommodate boats with high freeboards. Draw a route with wireless chartplotter integration, and let the trolling motor automatically navigate the route while you fish. The included remote makes speed and heading adjustments easy from anywhere on the boat. Plus, it's saltwater-rated for advanced corrosion protection.

Force Kraken Trolling Motor 63", Black with GT 56 xdcr - Part no. 010-02573-00 Force Kraken Trolling Motor 63", White without xdcr - Part no. 010-02574-00 Force Kraken Trolling Motor 75", Black with GT 56 xdcr - Part no. 010-02573-10 Force Kraken Trolling Motor 75", White without xdcr - Part no. 010-02574-10 Force Kraken Trolling Motor 90", White without xdcr - Part no. 010-02574-20

## **CHARTPLOTTER INTEGRATION**



Wireless integration with your Garmin chartplotter allows you to create routes, patterns and tracks for the trolling motor to follow while you fish.



An integrated GT 56 transducer is available with black versions of the trolling motor, providing brilliant Ultra High-Definition sonar with virtually imperceptible electrical noise interference.





GARMIN



## **ADDITIONAL SERIES FEATURES**

- One of the most powerful trolling motors on the market, the Force Kraken's 100 lbs. of thrust are more than strong enough to counter winds and currents
- Anchor lock provides our most precise boat positioning, thanks to multi-band GPS and integrated AHRS for heading hold
- Sturdy composite shaft is built to endure harsh marine environments
- Efficient brushless motor design is optimised to operate in rough, open-water conditions at either 24 or 36 volts
- Included remote control device allows you to use point-and-go gesture steering to control the trolling motor — and it floats
- Brushless motor design produces minimal electronic interference for clear sonar returns

## **INCLUDED REMOTE CONTROL**

Part no.: 010-12833-00

For hands-freeing convenience, the included remote control with sunlight-readable display lets you control the trolling motor from anywhere on your boat, using its unique point-and-go gesture steering capabilities. Programmable keys on the device can be used to control your chartplotter. And for extra peace of mind, the remote will float if it's ever dropped overboard.







## **GMR FANTOM** RADARS




## GMR FANTOM™ 254/256 SERIES

With 250 watts of solid-state output, the new GMR Fantom 254 and 256 series radars give you the power you need for serious scanning you can trust. Your choice of 4' or 6' open arrays each provide the reach to track severe weather up to 96 nautical miles away. So you can see it sooner to avoid it better. Then for added safety on the water, exclusive MotionScope™ technology detects and highlights moving targets to help you recognize potential collision hazards or even track bird flocks that can lead you to the best fishing spots out there.

## SPECIAL FEATURES


#### MOTIONSCOPE TECHNOLOGY

Detect and highlight moving targets in different colours to help avoid collisions, find flocks of birds and track weather from 20' to 96 nautical miles.



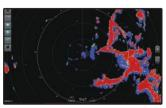
#### **AUTO BIRD GAIN**

Where there are birds on the water's surface, there are often fish below it. Auto Bird Gain helps you locate flocks of birds at the water's surface.




#### **ECHO TRAILS**

The radar's True Echo Trails feature displays a historical "trail" on the screen to help you quickly identify moving targets.




#### **AUTOMATIC MARPA ACQUISITION**

Enables automatic triggering and tracking of up to 30 MARPA traffic targets with no user prompting required.




#### PULSE COMPRESSION

This feature provides high-resolution imaging while maximizing energy to enhance target detection and identification.



#### SCAN-TO-SCAN AVERAGING

This technology aids in the reduction of sea clutter and interference, so you have a clear view of what's out there.



## THE LINEUP

Wattage

**Dome Dimension** 

**Open Array** 

**Dynamic Auto Gain and Sea Filter Settings** 

**Target Size Adjustment** 

MARPA Target Tracking

**Dual Radar Support** 

**Guard Zone** 

RPM

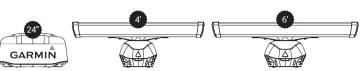
**Beam Width** 

Minimum Range

**Maximum Range** 

## GMR FANTOM™ RADARS





GMR Fantom radars feature MotionScope™ technology, which uses the Doppler effect to detect and highlight moving targets to help you avoid potential collisions, find flocks of birds and track weather. These radars fully integrate with select Garmin chartplotters.

## FEATURED — GMR FANTOM™ 24X




MOTIONSCOPE TECHNOLOGY PULSE COMPRESSION TECHNOLOGY

TRUE ECHO TRAILS HELP YOU QUICKLY IDENTIFY MOVING TARGETS IN RELATION TO YOUR BOAT

MARPA AUTOMATIC ACQUISITION ALLOWS FOR TRIGGERING AND TRACKING WITH NO USER PROMPTING




#### MOTIONSCOPE




MotionScope technology highlights moving targets so you can navigate around other boats or severe weather — or toward birds feeding at the surface.

#### **ECHO TRAILS**



Echo Trails leave a historical "trail" on the screen to help you quickly identify moving targets.

#### **DUAL RANGE WITH OVERLAY**



Dual range overlays show close and long-range, split-screen screen images at the same time.

#### **AUTO BIRD GAIN**



Auto Bird Gain helps locate flocks of birds at the water's surface where baitfish are also likely to be found.

GMR Fantom 18X	GMR Fantom 24X	GMR Fantom 54	GMR Fantom 56	GMR Fantom 124	GMR Fantom 126	GMR Fantom 254	GMR Fantom 256
010-00959-00	010-00960-00	K10-00012-17	K10-00012-18	K10-00012-08	K10-00012-08	K10-00012-22	K10-00012-22
50	50	50	50	120	120	250	250
20" dia., 9.8" high	25.4" dia., 9.8" high						
		4'	6'	4'	6′	4'	4'
•	•	•	•	•	•	•	•
•	•	•	•	•	•	•	•
Yes¹	Yes <sup>1</sup>	Yes <sup>1</sup>	Yes <sup>1</sup>	•	•	•	•
•	•	•	•	•	•	•	•
•	•	•	•	•	•	•	•
24/48/60	24/48/60	24/48	24/48	24/48	24/48	24/48	24/48
5.2° horizontal, 25° vertical	3.7° horizontal, 25° vertical	1.8° horizontal, 23° vertical	1.25° horizontal, 23° vertical	1.8° horizontal, 23° vertical	1.25° horizontal, 23° vertical	1.8° horizontal, 23° vertical	1.25° horizontal, 23° vertical
6 meters	6 meters	6 meters	6 meters	6 meters	6 meters	6 meters	6 meters
48 nm	48 nm	72 nm	72 nm	96 nm	96 nm	96 nm	96 nm

# **GMR** XHD3 OPEN-ARRAY RADARS





Designed for serious seafaring on yachts and sport fishing boats, these robust 4' and 6' open-array radars incorporate the latest Garmin magnetron technology to deliver high-definition imaging at all ranges for superior weather, obstacle and traffic detection. Antennas are built to withstand harsh conditions with a 100-knot commercial grade wind rating<sup>1</sup>.

## FEATURED — GMR XHD3 SERIES



CHOOSE 4, 12 OR 25 KW OF POWER OUTPUT FOR UP TO 96 NAUTICAL MILE RANGE ADVANCED SCAN
AVERAGING TECHNOLOGY
FILTERS OUT SEA CLUTTER

PULSE EXPANSION MAXIMISES ENERGY ON TARGET

OVERLAY RADAR ONTO CHART SCREEN AS A SINGLE DISPLAY OR SPLIT SCREEN WITH INDEPENDENT RANGE SETTINGS




#### SCAN AVERAGING




A first for Garmin magnetron radar, scan averaging helps filter out sea clutter and interference to enhance the detection and display of consistent targets.

#### ANGULAR TARGET SIZE ADJUSTMENT




Advanced image processing helps improve object shapes on-screen to optimise target interpretation at all range scales.

#### TRUE ECHO TRAILS



A historical "trail" of boats on the water is displayed on the screen, removing relative motion influence to help you quickly identify moving targets and potential collision threats.

#### AUTO BIRD GAIN AND BIRD MODE



Use these features to help locate flocks of birds at the water's surface where baitfish are also likely to

#### THE LINEUP GMR 434/436 XHD3 GMR 1234/1236 XHD3 GMR 2534/2536 XHD3 K10-00012-26 / K10-00012-27 K10-00012-28 / K10-00012-29 K10-00012-24 / K10-00012-25 **Transmit Power** 4 kW 12 kW 25 kW 1938 mm (GMR 436) 1938 mm (GMR 1236) 1938 mm (GMR 2536) **Dimensions (diameter)** 1325 mm (GMR 434) 1325 mm (GMR 1234) 1325 mm (GMR 2534) Rotation Speed (revolutions/min) 24 and 48 24 and 48 24 and 48 29.6 kg (GMR 436) 29.7 kg (GMR 1236) 30.4 kg (GMR 2536) Weight 27.6 (GMR 434) 27.7 (GMR 1234) 28.4 (GMR 2534) 1.1° (GMR 436) 1.1° (GMR 1236) 1.1° (GMR 2536) **Horizontal Beamwidth** 1.8° (GMR 2534) 1.8° (GMR 434) 1.8° (GMR 1234) Vertical Beamwidth Maximum/Minimum Range 72 nautical miles / 20 meters 96 nautical miles / 20 meters 96 nautical miles / 20 meters Waterproof According to Standard IPX6 IPX6 IPX6 **Power Supply** 11-32 V 10-32 V 10-32 V Power Consumption (typical) 55 W 70 W 70 W Power Consumption (standby) 18 W 18 W 18 W **Temperature Range** -25 to 55 C -25 to 55 C -25 to 55 C **Guard Zone with Alarm** Yes Yes Yes Cable Length 15 meters 15 meters 15 meters Polarization Horizontal Horizontal Horizontal **Trails** True True True **Dual Range** Yes Yes Yes

## GMR" XHD3 DOME RADARS







Loaded with advanced features typically found on open arrays, these 4-kW magnetron radars — in 18" or 24" sizes — bring high-definition imaging and fast target updates to boaters who want a quiet, compact dome radar for cruising or fishing offshore. Scan averaging, a first for Garmin magnetron radar, results in reduced sea clutter and interference on the display.

### FEATURED — GMR XHD3 SERIES



4 KW OF POWER OUTPUT FOR UP TO 48 NAUTICAL MILE RANGE ADVANCED SCAN AVERAGING TECHNOLOGY FILTERS OUT SEA CLUTTER ROTATION SPEEDS UP TO 60 RPM FOR FAST REDRAW RATES DUAL-RANGE OVERLAYS SHOW CLOSE AND DISTANT RADAR IMAGES WITH SPLIT-SCREEN VIEW



THE LINEUP	GMR 24 XHD3	GMR 18 XHD3	GMR 18 HD3
	010-02842-00	010-02841-00	010-02843-00
4 kW Transmit Power	•	•	•
Dual Range	•	•	
Radar Overlay Support	•	•	•
Power Consumption	40 W typical	40 W typical	40 W typical
Power Input	11-32 V DC	11-32 V DC	11-32 V DC
RPM	Up to 60 rpm, depending on settings	Up to 60 rpm, depending on settings	24
Beam Width	3.7° horizontal, 25° vertical	5.2° horizontal, 25° vertical	5.2° horizontal, 25° vertical
Trails	True	True	No
Minimum Range	20 meters	20 meters	20 meters
Maximum Range	48 nautical miles	48 nautical miles	36 nautical miles

### GMR™ HD3 DOME RADARS

For high-performance scanning at an entry-level price, the 18" GMR™ HD3 dome radars are designed for mariners who want to make the most of their time on the water. These robust 4-kW magnetron radars offer reliable target detection to maximise situational awareness in low-visibility conditions.

## FEATURED — GMR HD3 DOME RADAR



4 KW OF POWER OUTPUT FOR UP TO 36 NAUTICAL MILE RANGE

DUAL RADAR SUPPORT FOR ADDED REDUNDANCY

48 OR 24 RPM ROTATION SPEEDS

DYNAMIC AUTO GAIN ADJUSTS TO CONDITIONS







## **GNX™ 130 AND 120**



format instrument creates a beautiful "glass mast" display with superior readability in all conditions, day and night, with no fogging.

Designed for serious sailors who demand quality, precision and total integration. This high-precision glass-bonded 10" or 7" large

HIGH-PRECISION GLASS-BONDED BACKLIT LCD DISPLAY AVOIDS FOGGING

DIGITS ARE THE LARGEST DIGITS IN CLASS

DISPLAYS MORE THAN 50 SAILING AND BOAT PARAMETERS ALLOWS SEAMLESS SHARING OF SAILING DATA BETWEEN GARMIN DEVICES





Boat speed and VMG



Heading



Depth



True wind angle and true wind speed

## **GNX KEYPAD**

Part no: 010-12255-00



Control the GNX 120 or GNX 130 from a distance with this optional push-button keypad interface that can be mounted near the helm. Preset four buttons to dedicated configurations. Even adjust the background lighting of all displays with the touch of a button.

### **GNX 120 MAST BRACKETS**

Part no: 010-12236-00 (2 units), 010-12236-01 (3 units), 010-12236-02 (4 units)



Flat mount the GNX 120 display for a beautiful glass mast look using our carbon fiber mast brackets. Choose from three mast bracket options – 2, 3, or 4 units.

## **INSTRUMENTS**

## **GNX**™ WIND



A superb addition for all sailboats, GNX Wind features a highvisibility, glass-bonded backlit LCD display with customizable colours. Shows two data fields and a digital wind rose simultaneously to display true and apparent wind data, steering guidance, boat speed and more. It also offers 15 important marine parameters for wind, speed, navigation and customizable profiles and other configurations.

## GNX™ 20 & 21

GNX 20 Part no: 010-01142-00 / GNX 21 Part no: 010-01142-10



Perfectly designed marine instruments for both sailboats and power vessels, they're easy-to-read, clearly showing depth, speed, wind and 50 additional marine and vessel parameters. Preset auto-scroll function automatically cycles between screens.

#### GMI<sup>™</sup> 20 Part no: 010-01140-00



The GMI 20 has a 4" colour screen that displays depth, speed, wind, engine information and over 100 marine and vessel specific parameters based on your preference. Its glass-bonded finish lens resists fogging and increases contrast. Other features include a dedicated race timer that counts both down and up, with an internal beeper.

#### COMPATIBLE SENSORS AND INSTRUMENTS FOR GMI 20



## WIND TRANSDUCERS



Garmin gWind™ sensors feature a 3-bladed propeller and twinfin design for more accurate True Wind Speed (TWS) in lighter air and more stable True Wind Angle (TWA).

The GND 10 black box interface (part no. 010-01227-00) seamlessly integrates Nexus instruments and sensors with the Garmin family. It converts data between the Nexus Network and NMEA 2000 to provide compatibility between Nexus and Garmin products, including gWind™, gWind™ Wireless and gWind™ Race transducers. Simple plug-and-play installation between Nexus and NMEA 2000, with USB connectivity, eliminates the need for user setup and system configuration.

### GWIND™ TRANSDUCER

Part no: 010-01227-00



Features twin-fin technology with 3-bladed propeller for more accurate True Wind Speed in lighter air while the twin-fin design gives a more stable True Wind Angle. Includes a GND 10 black box.

## **GWIND WIRELESS 2 TRANSDUCER**

Part no: 010-01616-00



An easy-to-install solution that eliminates running wires through masts up to 50 feet. Accurate wind signals are sent via an ANT® connection directly to a GNX™ Wind instrument or compatible Garmin GPSMAP® series chartplotters¹. Solar panel mounted on the transducer arm provides power to the internal solar-charged battery that lasts 3 years and is easily replaced.

## **GWIND RACE TRANSDUCER**

Part no: 010-01228-00



Designed for racing sailboats, the gWind Race features a 3.3 feet (1 meter) straight pole that raises the transducer above the mast to remove turbulence errors. Includes a GND 10 black box.

## **INSTRUMENT PACKS**

## **GNX WIRELESS WIND PACK**

Part no.: 010-01616-10

GNX Wind and gWind Wireless 2.



## **GNX WIRELESS SAIL PACK 52**

Part no.: 010-01616-40

GNX Wind, GNX 20, gWind Wireless 2 and DST810 (depth, speed & temperature).



### **GNX WIRELESS SAIL PACK 43**

Part no.: 010-01616-30

GNX Wind, GNX 20, gWind Wireless 2, GST 43 (speed and temperature), GDT 43 (depth & temperature) and NMEA 2000 adapters.



## **GNX WIRED SAIL PACK 43**

Part no.: 010-01248-60

GNX Wind, GNX 20, gWind, GST 43 (speed and temperature), GDT 43 (depth & temperature) and NMEA 2000 adapters.



### **GNX WIRED SAIL PACK 52**

Part no.: 010-01248-70

GNX Wind, GNX 20, gWind, GND 10 and DST810 (depth, speed & temperature).



## **GMI WIRED START PACK 52**

Part no.: 010-01248-80

GMI 20, gWind, GND 10 and DST810 (depth, speed and temperature).



## **SAILASSIST**

To improve your sailing experience, GPSMAP® series chartplotters include special preloaded sailing features such as laylines, enhanced wind rose, heading and course-over-ground lines, true wind data fields and tide/current/time slider. For racing, there are prerace guidance, synchronised race timer, virtual starting line, time to burn and lay line data fields¹.

#### LAYLINES



View laylines and other critical data right on your chartplotter screen.

#### PRERACE GUIDANCE



Displays high-resolution Depth Range Shading for up to 10 depth ranges, so you can view your designated target depth.

#### WIND GRAPHS



Clear graphs of True Wind Direction, Apparent Wind Angle, True Wind Speed and Apparent Wind Speed.

#### **POLAR TABLE DATA**



View laylines and other critical data right on your chartplotter screen.







## $\mathsf{VHF}$

## CORTEX® V1 MARINE RADIO

Part no: 010-02814-20

A revolution in marine communication that will change your VHF experience forever. With an intuitive touchscreen handset engineered for durability, the Cortex V1 is a communications hub that integrates strong, clear audio with the power of AIS collision avoidance — plus remote systems monitoring and control from on board or ashore.

- With up to 85 dBA of crystal-clear audio power, the Cortex V1 system delivers superior sound quality.
- The included Cortex H1 handset offers easy one-hand operation with touchscreen, click-wheel and select keys.
- A built-in SOTDMA AIS transponder proactively warns you of certain collision threats with voiced alerts.
- Quickly initiate digital selective calling direct calls by tapping the AIS boat symbol on the handset's touchscreen.
- Cortex apps let you monitor boat systems, receive alerts and remotely control devices from your compatible smartphone.
- NMEA 2000® networking allows you to view Cortex data on your connected MFDs and chartplotters.



## VHF, AIS AND MONITORING

Cortex V1 is an advanced multi-station VHF radio with remote monitoring and control. The Cortex V1 system includes a Cortex M1 hub and Cortex H1 tethered handset. Connect additional Cortex handsets (sold separately) for even more freedom and control on board.

## **ANCHOR WATCH**

Whether you're onboard or ashore, you can know for sure your boat is securely anchored. Cortex smartAIS accurately tracks boat movement, heading and bow position, alerting you if your anchor drags.

### **NEVER MISS A WORD**

The Cortex system's cutting-edge SquelchEQ control is constantly adjusting for optimum listening performance, while its unique omni watch actively listens to all VHF frequency channels simultaneously and records each active channel for a playback period. With Cortex, you'll truly never miss a word.

### **ONE-TOUCH DSC**

Cortex lets you initiate DSC direct calls with other vessels by simply tapping the vessel icon on your handset. Initiate VHF calls to friends from the saved favorites list, nearby vessel directory list or quickly hail another vessel from the collision avoidance situation screen when every second counts.

### **COLLISION AVOIDANCE**

Cortex smartAIS continuously monitors AIS information from other boats and calculates crossing situations, generates collision alarms and provides easy-to-understand avoidance cues. Data from its built-in heading sensor is also broadcast, so other vessels can clearly identify which direction your boat is moving.

### VHF VOICE FI FXIBII ITY

Connect up to 5 portable and powertethered style Cortex handsets wirelessly via Wi-Fi® link to the Cortex M1 hub. Keep a portable handset with you for continual VHF communications access from anywhere on your boat.

#### VHF 115 MARINE RADIO

Part no: 010-02096-00



Essential fixed-mount VHF marine radio with 25-watt transmit power and built-in GPS. Standard Class D digital selective calling (DSC) and easy plug-and-play installation to compatible chartplotters and MFDs via the NMEA 2000® network.

#### VHF 315 MARINE RADIO

Part no: 010-02047-00



Modular black box VHF marine radio with built-in GPS receiver¹. Includes GHS II Wired VHF Handset and active speaker to use as an intercom between up to 3 stations. Connect a 30-watt capable hailer for two-way broadcast and listening. Easy plug-and-play installation to compatible chartplotters and MFDs the NMEA 2000® network.

#### VHF 215 MARINE RADIO

Part no: 010-02097-00



Fixed-mount VHF marine radio with relocatable fist microphone handset. Compatible with GHS II Wired VHF Handset. It has 25-watt transmit power with built-in GPS and standard Class D DSC, and easy plug-and-play installation to compatible chartplotters and MFDs via the NMEA 2000® network.

#### **GHS™ 11 WIRED VHF HANDSET**

Part no: 010-01759-00



Full-function wired VHF Handset compatible with VHF 215, VHF 215 Garmin AIS and VHF 315. Clear 2" display, mounting flexibility using the 32' extension cable from the VHF marine radio and convenient 1' to nearly 5' coiled cable to the handset.

#### VHF 215 AIS MARINE RADIO

Part no: 010-01654-00



Fixed-mount VHF marine radio with built-in Class B CSTDMA AIS receiver. Easy plug-and-play installation to compatible chartplotters and MFDs to display AIS targets via the NMEA 2000® network. Flexible mounting with relocatable fist microphone handset and compatible with GHS II Wired VHF Handset.

THE LIMEUD					
THE LINEUP	VHF 115	VHF 215	VHF 215 AIS	VHF 315	Cortex V1
	010-02096-00	010-02097-00	010-02098-00	010-02047-00	010-02814-20
Display	2.5"	3.2"	3.2"	2"	4" colour touch
Intercom	•	Yes (requires GHS 11i)	Yes (requires GHS 11i)	Yes (up to 3 stations)	Yes (one way)
Hailer & Horn	•	Yes	Yes	Yes	Yes
Built-in AIS	•	•	Class B CSTDMA	•	Class B SOTDMA
Compatible Handsets	•	GHS 11i (additional)	GHS 11i (additional)	GHS 11i (additional)	Cortex H1P and H1P (up to 5 direct to Cortex WiFi®)
Channel Scanning	Yes	Yes	Yes	Yes	Yes
Watch	Dual/Tri	Dual/Tri	Dual/Tri	Dual/Tri	Omni
Record/Playback	•	•	•	•	Yes (all channels)
Off-boat Monitoring	•	•	•	•	Yes

## AIS

#### **CORTEX® M1 SMARTAIS**

Part no: 010-02815-20

The Cortex M1 hub combines advanced collision avoidance technology with proactive alerting plus remote monitoring and control of onboard systems from your compatible smartphone.

- A high-speed Class B SOTDMA smartAIS transponder transmits your boat's location and heading and proactively warns of certain collision threats.
- Features Anchor Watch for anchor drag alerts and receives man overboard beacon transmissions.
- Cortex M1 is VHF-ready. Simply add a Cortex handset (sold separately) for full VHF radio capability.
- Cortex apps let you monitor boat systems, receive alerts and remotely control devices from your compatible smartphone.
- A GPIO port and supplied cable allow you to monitor bilge pumps, security sensors, shore power and more.
- NMEA 2000® networking allows you to view Cortex data on your connected MFDs and chartplotters.







#### **ANCHOR WATCH**

Using actual anchor position from the bow and the Cortex built-in heading sensor, smartAIS tracks boat movement and sounds an alarm if the anchor drags or if there is a change in wind speed, direction or water depth. While on your boat, get alerts on your compatible mobile device via the Cortex Onboard™ app — or via the Cortex Monitor™ app when you're ashore.

### REMOTE MONITORING AND CONTROL

Check boat status, receive alerts and control devices with Cortex remote monitoring access using the Cortex Monitor app. Directly connect up to 5 external sensors to your system for added monitoring capability.

#### **COLLISION AVOIDANCE**

Cortex M1 is a full Class B SOTDMA transceiver combining GPS, AIS and heading data with smart logic to proactively warn you of certain collision risks with alarms or voice-annunciated alerts that escalate until acknowledged. AIS vessel information (name, bearing and relative position) is continuously provided using AIS information broadcast from other boats.

#### **CORTEX ONBOARD APP**

While you're on your boat, the Cortex Onboard app can serve as your primary interface with your Cortex M1 hub, allowing you to monitor boat status, receive alerts, view instrument data and display AIS screens on your compatible smart device.

#### MAN OVERBOARD

Cortex smartAIS continuously watches for man overboard (MOB) activations, sounding an alarm when it detects one. MOB can be manually activated via the Cortex Onboard app or automatically from an AIS MOB beacon — which launches a track-back mode for quicker retrieval.

#### **NETWORK CONNECTIVITY**

Cortex can receive and broadcast information over NMEA 0183 and NMEA 2000® networks, making it compatible with all modern chartplotters and multifunction displays.



#### **CLASS B SOTDMA**

Class B SOTDMA AIS is self-organisation and offers increased benefits over regular Class B CSTDMA. Increased transmission power guaranteed time slot allocation helps ensure your position report is received by other vessels. Transmission rate is also increased when your vessel is traveling at increased speed.

#### AIS ON YOUR CHART PLOTTER

Cortex® M1 and AIS 800 AIS transceivers feature NMEA 2000®/0183 connectivity for easy integration with compatible chartplotters and multifunction displays. See AIS target vessels in range on your chartplotter.

#### AIS™ 800

Increase your situational awareness and confidence on the water with the AIS 800 transceiver. Featuring Class B SOTDMA with 5 watts of transmit power, AIS 800 broadcasts position reports faster with increased speed over regular Class B CSTDMA. Transmit your vessel information to other vessels' AIS receivers in your area so you can be seen. Receive AIS target data from other vessels and plot those on a NMEA 2000® networks chartplotter or multifunction display. An internal VHF antenna splitter allows the VHF and AIS to share a single antenna. A built-in GPS ensures your broadcasted position reports are accurate for other vessels.

- Easy-to-use, reliable communication transmits your vessel information to other AIS receivers in your area while receiving AIS target data
- $\bullet$  5 watts of transmit power with Class B SOTDMA provides faster positioning reporting with increased speed
- Built-in GPS with connector for optional external antenna
- NMEA 2000® connectivity for easy integration with compatible chartplotters and multifunction displays
- Internal VHF antenna splitter allows VHF and AIS to share a single antenna

#### **COLLISION WARNINGS**



Potential risks are displayed, helping to minimise the risk of collision.

#### **IDENTIFICATION**



Sends detailed vessel data, allowing easy identification.

#### **CLEAR OVERVIEW**



Shows you the surroundings and the vessels around your boat.

#### SOCIAL SEAMANSHIP



Spot your friends quickly and enjoy direct ship-to-ship communication.



# SATELLITE TV DOME POWERED BY KVH®







With 30% greater reception than other systems, you'll enjoy satellite TV reception where few others can provide it. Our GTV5 and GTV6 satellite TV antenna, powered by KVH and available as part of a Garmin bridge package, offers outstanding high-performance tracking and reception as well as compatibility with DIRECTV U.S., DISH Network, Bell TV, Sky Mexico, Sky Italia, Sky U.K. and circular and linear Ku-band services worldwide. This rugged system is ideal for sportfishing boats or boats venturing offshore or to the islands.



POWERED BY KVH

SATELLITE TV ANTENNA

WITH 30% GREATER RECEPTION THAN OTHER SYSTEMS

SUPPORTS MULTIPLE RECEIVER INSTALLATIONS



#### **ADDITIONAL SERIES FEATURES**

- GTV6 Satellite TV Dome Ultra high-efficiency, 24" (60 cm) diameter antenna features proprietary KVH® RingFire™ technology for stronger signals, wider geographic coverage and better reception
- 18" (45 cm) diameter GTV5 Satellite TV Dome features proprietary KVH® RingFire™ technology for stronger signals, wider geographic coverage and better reception
- Supports DIRECTV® U.S., DISH Network®, Bell TV, Sky Mexico, Sky Italia, Sky U.K. and circular and linear Ku-band services worldwide
- · Supports multiple receiver installations
- · Low elevation angle for better tracking in northern latitudes
- · Linear Universal Quad LNB configuration offers optional built-in GPS and autoskew
- The TV-Hub, a streamlined IP-enabled antenna control unit, enables automatic satellite switching
- User-friendly interface provides a wizard for easy installation and setup as well as system information at your fingertips from any smartphone, tablet, smart TV or computer



# BOXES BOXES



# **SONAR BLACK BOXES**

#### GSD 26 Part no: 010-00958-00



The GSD 26 professional CHIRP sonar module is serious sportfishing technology that takes clear, concise target separation to far greater depths than traditional sonar.

#### GSD 25 Part no: 010-01159-00



The GSD 25 premium 1 kW CHIRP traditional sonar module is a remote network solution that provides outstanding fish-finding and bottom tracking capabilities with CHIRP ClearVü and CHIRP SideVü scanning sonar.

GSD 24 Part no: 010-00957-00



With up to 2,000 Watts of transmit power and a high-dynamic range receiver, the GSD 24 brings highdefinition, dual-frequency imaging to your compatible Garmin chartplotter.

#### GCV<sup>™</sup> 20

Part no: GCV 20: 010-00958-00, GCV 20 w/ xdcr GT34UHD: 010-02055-00



The Garmin GCV 20 Ultra High-Definition black box sonar adds both SideVü and ClearVü with CHIRP scanning sonar technology to your compatible Garmin chartplotter.

THE LINEUP	GSD 26	GSD 25	GSD 24	GCV 20
Garmin Marine Network Ports	1	1	1	3
Frequencies Supported	25-210 kHz (dependent on transducer)	Traditional: 50/200, 77/200, 83/200 Single Channel CHIRP. 40-250 Dual Channel CHIRP. 40-250 SideVü/ClearVü: CHIRP 455/800 and CHIRP 260/455 (dependent on transducer)	50/200 kHz	Ultra High-Definition ClearVü: 0.8 MHz (800 kHz), CHIRP range: 760-880 kHz Ultra High-Definition SideVü: 1.2 MHz (1,200 kHz), CHIRP range: 1,060-1,170 kHz
Transmit Power	25-3,000 W rms	1 kW	25-2,000 W rms	500 W rms
ClearVü/Sideü		•		•
Max Depth	10,000 ft (3,048 m)	5,000 ft. (1,524 m)	5,000 ft. (1,524 m)	200' Ultra High-Definition ClearVü 125' to each side Ultra High-Definition SideVü, 250' total, at a maximum depth of 30'
Traditional CHIRP capable	•	•		
Power Input	10-35 V	10-35 V	10-35 V	10-35 V
Power Usage	100 W maximum	27 W maximum	40 W maximum	10.5 W maximum
Compass-safe distance	23.6 in. (60 cm)	11.8 in. (30 cm)	15.75 in. (40 cm)	10.2 in. (26 cm)





# STRIKER VIVID SERIES





See fish and structure in colorful detail with the easy-to-use STRIKER™ Vivid Series fishfinders. Available in screen sizes ranging from 4" to 9", these devices feature high-contrast colour palettes with support for traditional and scanning sonar capabilities to make it easier to see what's beneath the surface. Built-in high sensitivity GPS lets you mark your favourite fishing spots and easily navigate back to them.

#### FEATURED — STRIKER PLUS 7SV




BRIGHT, SUNLIGHT-READABLE SCREEN WITH VIVID SCANNING SONAR COLOUR PALETTES AVAILABLE WITH TRANSDUCER FOR CHIRP TRADITIONAL, CLEARVÜ AND SIDEVÜ SCANNING SONAR

BUILT-IN GPS LETS YOU MARK WAYPOINTS, CREATE ROUTES AND VIEW BOAT'S SPEED INCLUDES BUILT-IN QUICKDRAW CONTOURS MAPPING



#### **CHIRP TRADITIONAL**



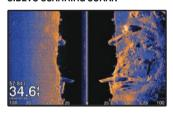
Crisp, clear CHIRP traditional sonar.

#### CLEARVÜ SCANNING SONAR



See images of what's under your boat.

#### SIDEVÜ SCANNING SONAR



Get incredibly clear images of what's off to either side of your boat.

#### QUICKDRAW CONTOURS MAPPING



Create and store maps as you fish with 1' contours for up to 2 million acres.

THETTMEND							
THE LINEUP	STRIKER 4	STRIKER Plus 4	STRIKER Vivid 4cv	STRIKER Vivid 5cv	STRIKER Vivid 7cv	STRIKER Vivid 7sv	STRIKER Vivid 9sv
	010-01550-01	010-01870-01	010-02550-01	010-02551-01	010-02552-01	010-02553-01	010-02554-01
Built-in GPS	•	•	•	•	•	•	•
Quickdraw Contours		•	•	•	•	•	•
Garmin CHIRP Traditional <sup>1</sup>	•	•	•	•	•	•	•
CHIRP ClearVü <sup>1</sup>			•	•	•	•	•
CHIRP SideVü <sup>1</sup>						•	•
Built-in Wi-Fi®					•	•	•
ActiveCaptain® App Compatible¹					•	•	•
Transducer and Mounts Included	•	•	•	•	•	•	•

# STRIKER CAST



Why guess where to find fish? See exactly where they're hiding with the durable STRIKER™ Cast series castable sonars.

Just download the STRIKER Cast app, pair your mobile device with the sonar, and go fishing in minutes. Cast from shore, dock or watercraft, and reel back in to locate and display fish, wirelessly streaming sonar up to 200′ to your smartphone or tablet.

010-02246-02 | STRIKER Cast, GPS 010-02246-00 | STRIKER Cast, Non GPS



STREAMS LIVE SONAR

PAIR WITH STRIKER CAST APP, FOR IOS AND ANDROID

UP TO 200' SONAR RANGE

10+ HOURS BATTERY LIFE<sup>1</sup>



#### SCAN FISH BY PHONE



Wirelessly stream sonar to view fish and structure up to 200' in any direction via the STRIKER™ Cast app on your smartphone or tablet.

#### SELECTABLE MODES



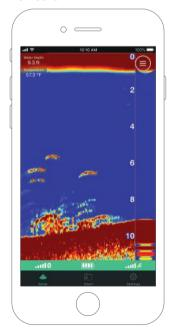
Choose your views from easy-tointerpret traditional 2-D sonar and ice fishing flasher modes, with setting adjustments for gain, range and more.

#### QUICKDRAW CONTOURS



GPS model offers waypoint marking and Quickdraw Contours, letting you create and save your own fishing maps with 1' contours.

#### FISH ICONS



Turn on fish icons to view graphic images of fish targets and their depth readings, so you'll know exactly where to drop your line.







# GHP" REACTOR 40 AUTOPILOT SERIES





Reactor™ 40 hydraulic autopilot keeps you on course at cruising speeds, minimises heading error, reduces power consumption and more, so you can be more comfortable while cruising. Solidstate 9-axis Attitude Heading Reference System (AHRS) sensors provide reliable vessel control in all sea and weather conditions and consistent heading accuracy within 2 degrees. Our Shadow Drive™ technology lets you easily take back control of the helm just by turning the wheel - automatically disengaging the autopilot. It's easy to control from your compatible Garmin chartplotter, and Reactor 40 can follow auto-guided routes<sup>1</sup> with compatible chartplotters and Garmin Navionics+™ and Garmin Navionics Vision+™ cartography, as well as legacy BlueChart g3 and q3 Vision charts. Flexible mounting options<sup>2</sup> and guick, easy commissioning make installation easier. For boats without a good, clean magnetic location to mount the CCU, Reactor 40 also supports heading inputs from third-party NMEA 2000® sensors such as GPS compas

#### **ADDITIONAL SERIES FEATURES**

- 9-axis Attitude Heading Reference System (AHRS) sensors provide reliable vessel control in all sea and weather conditions and consistent heading accuracy within 2 degrees
- Shadow Drive™ technology automatically disengages the autopilot when you turn the wheel
- Control the autopilot directly from the screen of your compatible chartplotter
- Access Auto Guidance+¹ with compatible chartplotters and Garmin Navionics+™ and Garmin Navionics Vision+™ cartography. Auto Guidance is also available with BlueChart g3 and g3 Vision charts
- Supports third-party heading sensors or GPS compasses via the NMEA 2000® network

#### **ACCESSORIES FOR REACTOR AUTOPILOTS**



#### GHC<sup>™</sup> 50 CONTROL UNIT Part no: 010-02731-00

With its 5" WVGA edge-to-edge glass touchscreen interface and both wireless and wired control options, the GHC 50 autopilot instrument is styled to match the latest GPSMAP® premium chartplotters. It's powered by the NMEA 2000 network for seamless connectivity with Garmin MFDs and other units on your vessel.



#### REACTOR™ AUTOPILOT REMOTE Part no: 010-12833-10

The ultimate in onboard freedom and convenience all in the palm of your hand. Bright colour display and new gesture controls let you coursecorrect with ease.



#### GRF 10 RUDDER SENSOR Part no: 010-11829-00

Pair this GRF 10 rudder feedback sensor with your autopilot to provide rudder position feedback to detect and avoid rudder stops.



#### GNA 10 JOG LEVER ADAPTER

Part no: 010-13007-00

Use the GNA 10 to connect a jog lever to Reactor 40 autopilots on displacement hull work boats or trawlers. Adjust heading hold with the jog lever or access Power Steering mode to move the rudder without autopilot guidance.

#### GHP™ REACTOR 40 STEER-BY-WIRE AUTOPILOT

These corepacks bring our GHP Reactor 40 autopilot technology to vessels with select steer-by-wire control systems, including Yanmar® Electric Power Steering for the JC10 Joystick system, Teleflex® Optimus™ systems, Yamaha® Helm Master™ systems, Volvo Penta® Inboard Performance Systems and ZF® 2800 Pod Drive steerings systems.



GHP REACTOR 40 STEER-BY-WIRE STANDARD COREPACK
Part no: 010-02794-03



GHP REACTOR 40 STEER-BY-WIRE YAMAHA® HELM MASTER™ COREPACK Part no: 010-02794-04



GHP REACTOR 40 STEER-BY-WIRE VOLVO PENTA® COREPACK
Part no: 010-02794-06

#### ADDITIONAL SERIES FEATURES

- Solid-state 9-axis AHRS, reacts to the sea to hold course, even when the boat is unstable
- Standard corepack: supports steering systems from Yanmar® JC10
   Joystick system, Teleflex® Optimus™ systems and ZF® 2800 system
- Corepack for Yamaha®: supports Yamaha Helm Master systems
- Corepack for Volvo Penta®: supports Volvo Penta IPS and stern drive joystick systems
- Minimises heading error, course deviation, rudder movement, power consumption, while providing a comfortable ride

- · Mounts in any orientation
- · NMEA 2000 interface
- · Minimal commissioning and calibration takes just five minutes
- Provides advanced features to compatible Garmin chartplotters such as route following, route engage, and Autopilot Virtual Device
- Connects to up to 3 GHC<sup>™</sup> 50 control units
- · Add optional Autopilot Remote for control anywhere on your boat

#### GHP™ REACTOR 40 HYDRAULIC AUTOPILOTS

GHP Reactor 40 hydraulic corepack (pump sold separately) Part no: 010-02794-00 GHP Reactor 40 hydraulic with SmartPump corepack Part no: 010-02794-01

This robust unit gives powerboat users an easy-to-use autopilot system to rely on for navigation. The optional SmartPump features a more powerful, brushless motor-driven pump that is suitable for most users. It offers Intelligent Rudder Rate Technology (IRRT) which adjusts the rudder speed to the speed of your boat to ensure safer and more stable operation.

#### **ADDITIONAL SERIES FEATURES**

- · Complete packages designed for hydraulically steered powerboats and sailboats
- Solid-state 9-axis AHRS, reacts to the sea to hold course, even when the boat is pitching and rolling
- Minimises heading error, course deviation, rudder movement, power consumption, while providing a comfortable ride
- · Mounts in any orientation
- · Minimal commissioning and calibration takes just five minutes
- One SmartPump™ fits most hydraulically steered boating applications
- · NMEA 2000 interface



- Small, brushless SmartPump™ delivers better thermal performance, higher reliability, and lower power consumption
- · Optimal performance for all steering cylinder sizes from 4 to 17 cubic inches
- · Intelligent Rudder Rate Technology (IRRT)
- Patented Shadow Drive<sup>™</sup> technology keeps you in control even when autopilot is engaged
- Provides advanced features to compatible Garmin chartplotters such as route following, route engage, and Autopilot Virtual Device
- Connects to up to 3 GHC<sup>™</sup> 50 control units

#### **PUMPS**

1.2-LITRE PUMP KIT


Part no: 010-00705-64



2-LITRE PUMP KIT

Part no: 010-00705-63





#### GHP™ REACTOR 40 MECHANICAL AUTOPILOT

GHP Reactor 40 Mechanical/Retrofit/Solenoid Corepack Part no: 010-02794-02

You never know when an extra crew member can come in handy. Maybe the wind picks up, and you have to leave the wheel to raise the sails or pull in fenders. Even in calm conditions, you sometimes need to hand over to someone else. That's where this below-deck autopilot system comes in, ideally suited for sailboats or powerboats with direct or cable-actuated steering systems.

# Follow Route 152% 169 2.437 (Ro.95)

#### **ADDITIONAL SERIES FEATURES**

- · Ideal for sailboats with direct or cable-actuated steering systems
- Retrofit with your existing autopilot actuator or use with one of several Garmin linear actuator options (sold separately)
- Solid-state 9-axis AHRS, reacts to the sea to hold course, even when the boat is pitching and rolling
- Minimises heading error, course deviation, rudder movement, power consumption, while providing a comfortable ride
- · Mounts in any orientation
- · Minimal commissioning and calibration takes just five minutes
- · Engineered from corrosion-resistant components

- · NMEA 2000 interface
- Enter your boat's displacement or its planning speed, and Reactor will take into consideration the various steering characteristics that are required
- Provides advanced features to compatible Garmin chartplotters such as route following, route engage, and Autopilot Virtual Device
- Connects to up to 3 GHC<sup>™</sup> 50 control units
- The Reactor 40 autopilot can follow auto-guided routes with compatible chartplotters and Garmin Navionics+™ and Garmin Navionics Vision+™ cartography, as well as legacy BlueChart g3 and g3 Vision charts
- Add optional Autopilot remote for control anywhere on your boat

#### **DRIVE UNITS**

CLASS A MECHANICAL DRIVE UNIT FOR BOATS UP TO 13 TONNES

Part no: 010-11572-00



CLASS B COMPACT HYDRAULIC DRIVE UNIT FOR BOATS UP TO 22 TONNES


Part no: 010-12029-00



CLASS B HYDRAULIC DRIVE UNIT FOR BOATS UP TO 36 TONNES

Part no: 010-11573-00





#### GHP™ COMPACT REACTOR 40 HYDRAULIC AUTOPILOTS

Designed for boats less than 30 feet long to provide relief from manually holding the wheel to maintain course in heavy currents or winds<sup>1</sup>. Solid-state 9-axis AHRS technology delivers less heading error, course deviation, rudder movement, power consumption and a more comfortable ride. Easy to install with flexible mounting options and guick, easy commissioning via a compatible chartplotter or GHC 50.







GHP COMPACT REACTOR 40 HYDRAULIC COREPACK WITH GHC 50 Part no: 010-02794-07



GHP COMPACT REACTOR 40 HYDRAULIC COREPACK Part no: 010-00705-06

#### ADDITIONAL SERIES FEATURES

- Solid-state 9-axis AHRS, reacts to the sea to hold course, even when the boat is unstable
- · Designed for boats boats less than 30 feet long
- Available in 3 pack configurations:
   GHP Compact Reactor Hydraulic Autopilot with GHC 50 and Shadow
   Drive™, GHP Compact Reactor Hydraulic Autopilot with GHC 50 and
   GHP Compact Reactor Hydraulic Autopilot
- Provides an extra set of hands, relief from manually holding the wheel to remain on course in heavy currents or winds
- Easy-to-install CCU provides flexible mounting options and quick, easy commissioning

- · NMEA 2000 interface
- · Minimal commissioning and calibration takes just five minutes
- 1 L geared pump supports hydraulic steering cylinders up to 10 cubic inches
- Provides advanced features to compatible Garmin chartplotters such as route following, route engage, and Autopilot Virtual Device
- Easy to add GHC 50 and Garmin patented Shadow Drive at any time if not initially included
- · Add optional Autopilot remote for control anywhere on your boat



#### REACTOR 40 KICKER AUTOPILOT

Reactor™ 40 Kicker Autopilot with GHC™ 50 Display Part no: 010-02794-09


Reactor™ 40 Kicker Autopilot without GHC™ 50 Display Part no: 010-00705-95

The Reactor™ 40 kicker autopilot is specially designed for boats with small petrol outboard motors up to 20 horsepower. Your Reactor 40 kicker autopilot can help you maintain heading hold and route to keep you on course — even against wind, waves or heavy current. It includes a convenient floating handheld remote control with bright, sunlight-readable display. The Reactor 40 kicker autopilot makes it easy to fine-tune your autopilot throttle setting with the touch of a button and to quickly drop to idle speed when netting a fish. Enjoy easy integration with our included GHC™ 50 display, compatible Garmin chartplotters or NMEA 2000® network-compatible GPS system for a seamless onboard setup.



#### **ADDITIONAL SERIES FEATURES**

- Specially designed for boats with small petrol outboard motors up to 20 horsepower
- Helps maintain heading hold and route to keep you on course even against wind, waves or heavy current
- Includes convenient floating handheld remote control with a bright, sunlight-readable display
- Easily fine-tune autopilot throttle setting with the touch of a button to quickly drop to idle speed when netting a fish
- Easy to install and integrate with our included GHC<sup>™</sup> 50 display, compatible Garmin chartplotters or NMEA 2000® network-compatible GPS system







# MARINE CAMERAS



Garmin marine cameras add security and heightened awareness to your vessel. They provide an extra set of eyes to monitor areas above or below decks — even in low light — making them perfect for engine rooms. The small size and rugged weatherproof cases allow you to install them nearly anywhere on your boat.

#### GC<sup>™</sup> 200 MARINE IP CAMERA



MONITOR AREAS ABOVE AND BELOW DECK IN REAL TIME

HD RESOLUTION IMAGES EVEN IN LOW LIGHT STREAM VIDEO FROM UP TO 4 CAMERAS AT A TIME ON A SINGLE COMPATIBLE CHARTPLOTTER REVERSE-IMAGE SETTING HELPS WHEN BACKING OUT OF TIGHT LOCATIONS SUCH AS CROWDED MARINAS SHARE VIDEO ACROSS MULTIPLE COMPATIBLE CHARTPLOTTERS



#### GC™ 100 WIRELESS MARINE CAMERA

Part no: 010-01865-31

Compact wireless camera streams high-quality video to your compatible chartplotter and any other chartplotter on the same network. Effective in total darkness, it's perfect for the engine room. Easy to install and hardwired for power, the camera is ready to use with one-button setup.

#### GC<sup>™</sup> 14 MARINE CAMERA

Part no: 010-02667-00

Small and discreet, this camera delivers excellent quality images. Use it in multiple areas above or below decks, and view on one chartplotter or across multiple networked compatible chartplotters. It can help you back out of a crowded marina or keep an eye on your dark engine room.

THE LINEUP				
I TE LINEUP	GC 14 Maine Camera	GC 200 Marine IP Camera	GC 100 Marine Camera	
Boat monitoring camera	•	•	•	
Low-light vision	•	•	•	
Versatile mounting options	•	•	•	
Rugged housing	•	•	•	
Water rating	IPX7	IPX7	IPX7	
Video Resolution	976(H) x 582(V)	Up to 1920 x 1080P1	720p	
One-button startup			•	
Pair multiple camera		•	•	
Connection to Chartplotter	Analog	IP	Wi-Fi®	
Hardwired Power	12V	12V and POE	12V	



# **SURROUND VIEW SYSTEM**



In tight manoeuvring situations, the Garmin Surround View Camera System is a video guidance breakthrough. It's a fully integrated system of cameras that offers live bird's-eye view video monitoring for full 360-degree visibility around the boat from the helm. The video feed from the discreet, OEM factory-installed six-camera array seamlessly integrates with compatible Garmin chartplotters or MFD helm displays. The cameras also support situational awareness augmented reality features such distance markers (similar to automotive backup camera viewing) and a visual bumper that helps the captain see when docks or other objects breach preset barrier limits around the boat. Through-hull installation at the factory offers secure fit and calibration for reliable, low-maintenance operation.



LIVE BIRD'S-EYE VIEW VIDEO

**FULL 360-DEGREE** WRAPAROUND VIEW

6-CAMERA ARRAY ON BOARD

SLEEK IN-HULL **OEM INSTALLATION** 



#### SEEMLESS SITUATIONAL AWARENESS



The 360-degree video feed integrates with compatible Garmin chartplotters or MFD helm displays. Each camera view can also be monitored individually.

#### VISUAL BUMPER



A visual bumper feature helps the captain see when docks, piers or other objects breach preset barrier limits around the boat

#### DISTANCE MARKERS




In tight maneuvering situations, distance markers around the boat provide visual cues to help maintain safe clearance and separation.

#### ENGINEERED FOR LOW MAINTENANCE



Thru-hull OFM installation offers secure fit and calibration of the Surround View Camera System. For easy maintenance, any of the cameras can be replaced externally.







# **QUATIX® 7 SERIES**



Plot your paradise on the water and beyond with quatix 7, the multisport GPS marine smartwatch that has all the features you need on your boat and the ones you want off it. Your quatix 7 provides comprehensive connectivity with compatible Garmin chartplotters and other devices1 to offer autopilot control, Fusion-Link™ entertainment system control, sail racing assistance, integrated tide data on the watch face and much more. The watch comes in Classic, Solar and Sapphire editions - all of which let you enjoy full control of your boat from your wrist. All quatix 7 series watches feature an intuitive touchscreen interface, and the Sapphire editions add an ultrabright, high-resolution AMOLED colour display.



**COMPREHENSIVE BOAT** CONNECTIVITY

**COMPATIBLE WITH** GARMIN DEVICES1

24/7 HEALTH **MONITORING** AND SMART NOTIFICATIONS<sup>2</sup> **USE TRADITIONAL BUTTON CONTROLS** OR TOUCHSCREEN **INTERFACE** 

BUILT-IN ACTIVITY PROFILES FOR WATER AND LAND SPORTS

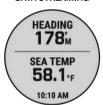


#### AUTOPILOT CONTROL<sup>2</sup>



Access the autopilot app for control from your wrist: change heading, engage pattern steering, follow a GPS route and more.

#### DATA STREAMING



Wirelessly connect with compatible devices to stream data - water depth, engine RPM, wind, custom inputs and more - directly onto your wrist.

#### MARINE CARTOGRAPHY



Never lose sight of where you are. Your quatix watch can support optional BlueChart® g3 charts.

#### SPORTS AND ADVENTURES



Built-in activity profiles let you track your pursuits on water and land, including golf, hiking, paddleboarding, kayaking and more.

#### MEDIA CONTROL



Play your favorite tunes and control your onboard entertainment system with the built-in Fusion-Link™ Lite app.

#### THE LINEUP quatix 7 quatix 7 Sapphire quatix 7X Solar 010-02540-61 010-02582-61 010-02541-61 **Bezel and Band** Stainless steel with blue silicone band Titanium with titanium band Titanium with titanium band Lens Material Power Glass™ Solar Charging Lens Corning® Gorilla® Glass DX Sapphire crystal **Display Type** MIP AMOLED MIP Connectivity BLUETOOTH®, ANT+®, Wi-Fi® BLUETOOTH®, ANT+®, Wi-Fi® BLUETOOTH®, ANT+®, Wi-Fi® Up to 28 days in smartwatch mode, with up to an Up to 18 days in smartwatch mode, Up to 16 days in smartwatch additional 9 days when solar charging; up to 89 hours **Battery Life** up to 57 hours in GPS mode mode, up to 42 hours in GPS mode in GPS mode, with up to an additional 33 hours when solar charging<sup>2</sup> **Water Rating** 10 ATM 10 ATM 10 ATM

# HANDHELDS

#### GPSMAP° 73 AND GPSMAP° 79S

Boaters and watersport enthusiasts everywhere swear by GPS 73 and GPSMAP 79s handhelds. They float! The 79 series features bright 2.6" LCD colour displays with built-in worldwide basemaps and a special MOB (man overboard) button. The GPS 73 includes SailAssist features, including virtual starting line, heading line, countdown timers and tack assist.





GPSMAP 73

GPSMAP 79S

#### GPSMAP® 276CX

All-terrain navigator with advanced GPS and GLONASS reception tracks your position in challenging environments. It has a large, sunlight-readable 5" screen plus built-in barometric altimeter and 3-axis compass. The GPSMAP 276CX also comes preloaded with a worldwide basemap and free 1-year BirdsEye Satellite Imagery subscription. Advanced mapping, connectivity and flexible mounting options are available; and it's water-rated to IPX7.



THE LIMEUD		1		
THE LINEUP	GPS 73	GPSMAP 79s	GPSMAP 86s	GPSMAP 86i
	010-01504-00	010-2635-00	010-02235-01	010-02236-01
Easy-to-use Handheld	•	•	•	•
Floats	•	•	•	•
SailAssist	•			
Back-lit Buttons	•	•	•	•
Colour Screen		•	•	•
Worldwide Basemap		•	•	•
Ability to Add Maps		•	•	•
Waypoints/Favorites/Locations	1,000	2,000	10,000	10,000
Routes	50	200	250	250
inReach® Satellite Technology¹				•
Memory/History		1.7 GB	16 GB	16 GB
Battery Life	18 hours	20 hours	40 hours	35 hours
Compass		Tilt- compensated 3-axis	Tilt-compensated 3-axis	Tilt-compensated 3-axis
Barometric Altimeter		•	•	•

# HANDHELDS

#### GPSMAP® 86 SERIES HANDHELDS

Cast off confidently with GPSMAP® 86 handheld series - Premium, floating handhelds with a sunlight-readable 3" colour display. GPSMAP 86i and 86s both support optional BlueChart g3 charts with integrated Navionics® data. Wireless connectivity makes these handhelds a virtual extension of your onboard marine system, displaying boat data from compatible chartplotters and instruments.

They also function as a remote control for convenient operation of your Garmin autopilot and FUSION® marine products. GPSMAP 86i allow you to stay in touch anywhere with inReach® satellite communication capabilities¹, two-way text messaging and interactive SOS. Share your position using GPS-based location tracking.







**GPSMAP 86i** 



#### INREACH® MESSENGER

Providing global two-way messaging and interactive SOS, the inReach Messenger satellite communicator keeps you connected with friends and family even when you're out of cell coverage¹. Texting and group messaging is easy when using the Garmin Messenger™ app. Or send/receive messages by using compatible Garmin handhelds, wearables or other devices. Seamless switching between Wi-Fi® wireless networking, cellular and satellite networks gives you the best connectivity and cost-efficiency for all your communications.





#### INREACH® MINI2 MARINE BUNDLE

The inReach Mini2 Marine bundle puts the rugged, compact inReach Mini2 satellite communicator on your boat for interactive SOS, two-way messaging and basic navigation via the global Iridium network<sup>1</sup>. The screw down mount, 12-volt power cable and wireless connectivity to compatible chartplotters let you add peace of mind to your adventures without taking up space on your helm. Off its mount, the internal, rechargeable lithium up to 14 days in default 10-minute tracking mode and up to 30 days with 30-minute tracking interval.



#### GRID 20 REMOTE INPUT DEVICE



The easy-to-use remote input device provides access and control of your entire Garmin marine System. It features a 360-degree joystick with a rotary knob and push-to-select button for easy chartplotter menu/setting navigation and fine control even in the worst conditions. You can designate 4 favorite keys to restore your system to a previously saved configuration.

#### 9-AXIS HEADING SENSOR



Our premium solution for exceptional heading accuracy allows for MARPA tracking and improves the radar overlay experience. With heading output at 10 Hz and accuracy of plus or minus 2 degrees, it ensures your chart orientation and boat heading line match up with reality, even at lower speeds. The 9-axis MEMS technology allows installation in nearly any orientation located away from magnetic interference. It's built to withstand bilge environments.

#### MSC 10 MARINE SATELLITE COMPASS



With multi-band GNSS and a fully integrated attitude and heading reference system, this satellite compass ensures a smooth and accurate GPS-derived heading and position on the water. It will also deliver precise pitch, roll and heave information — even in rough seas — to a compatible Garmin chartplotter (sold separately) via the NMEA 2000® network.

#### STEADYCAST™ HEADING SENSOR



SteadyCast heading sensor is a simple, easy-to-install solution that provides fast calibration and premium heading accuracy. It aligns your boat bow to its actual orientation so you know where you are casting according to your chartplotter screen. It's accurate even at low speed and effective in rough water.

#### **GARMIN USB CARD READER**



Save space on your helm with the compact, water-resistant SD™ card reader. It holds two full-size SD cards for quick access to charts, software updates and ActiveCaptain® data.

Featuring a 2"x 2" footprint, flush mounting and USB connection to the back of your chartplotter, this card reader easily integrates into a crowded dash or elsewhere at the helm.

#### **GPS 24XD RECEIVER**




Explore coastal waters with the GPS 24xd position receiver and antenna. Get precise location to within 1 meter with dual-frequency band GPS and heading accuracy even at slow speeds with magnetic heading sensors. System-compatible antenna versions are available for both NMEA 2000® and NMEA 0183

#### **GNA 10 JOG LEVER ADAPTER**

Part no: 010-13007-00



Use the GNA 10 to connect a jog lever to Reactor 40 autopilots on displacement hull work boats or trawlers. Adjust heading hold with the jog lever or access Power Steering mode to move the rudder without autopilot guidance.





#### **MFD Chartplotters**

GPSMAP 9227/9027

GPSMAP 9224/9024

GPSMAP 9222/9022

GPSMAP 9219/9019









Display size (diagonal)	27"	24"	22"	19"
Display type and resolution (pixels)	4k - 3840 x 2160			
Touch- or keyed panel	Multitouch	Multitouch	Multitouch	Multitouch
GPS receiver	10 Hz GPS/GLONASS, external			
Standard GPS antenna	External	External	External	External
Number of waypoints	5,000	5,000	5,000	5,000
Number of routes	100	100	100	100
J1939 Support	Yes	Yes	Yes	Yes
Garmin SmartMode™	Yes	Yes	Yes	Yes
Digital Switching support	Yes	Yes	Yes	Yes
NMEA 2000 compatible	Yes	Yes	Yes	Yes
NMEA 0183 compatible	Yes	Yes	Yes	Yes
Garmin Marine Network compatible	Garmin BlueNet™ 30 gateway required	Garmin BlueNet™ 30 gateway required	Garmin BlueNet <sup>™</sup> 30 gateway required	Garmin BlueNet™ 30 gateway required
Preloaded map	Garmin Navionics+™/Worldwide Basemap	Garmin Navionics+™/Worldwide Basemap	Garmin Navionics+™/Worldwide Basemap	Garmin Navionics+™/Worldwide Basemap
Garmin Navionics+/Vision+ Compatible	Yes	Yes	Yes	Yes
Auto Guidance+	Included/Compatible	Included/Compatible	Included/Compatible	Included/Compatible
ActiveCaptain™ support	Yes	Yes	Yes	Yes
Sailing Features	Yes	Yes	Yes	Yes
Wi-Fi® and ANT™ wireless connectivity	Yes, built-in	Yes, built-in	Yes, built-in	Yes, built-in
GRID™ 20 (Garmin Remote Input Device) compatible	Yes	Yes	Yes	Yes
FLIR® and Axis® IP camera support	Yes	Yes	Yes	Yes
FUSION-Link™ support	Yes	Yes	Yes	Yes
Video input	1 BNC composite 2 HDMI (HDCP compliant)			
Video output	1 HDMI	1 HDMI	1 HDMI	1 HDMI
AIS and DSC support	Yes	Yes	Yes	Yes
Sonar module support	Yes	Yes	Yes	Yes
Supported frequency (sonar)	Dependent on optional sonar module			
Transmit power	Dependent on optional sonar module			
Panoptix <sup>™</sup> support	Yes	Yes	Yes	Yes
Data card slots	2 SD™ cards	2 SD™ cards	2 SD™ cards	2 SD™ cards
Water rating	IPX7	IPX7	IPX7	IPX7
Mounting options	Flat or Flush	Flat or Flush	Flat or Flush	Flat or Flush
Power supply	10-35 V	10-35 V	10-35 V	10-35 V
Typical current draw at 12 Vdc:	7.2 A	6.5 A	5.2 A	4.6 A
Connections	Built-in wireless connectivity NMEA 2000: 1 port NMEA 0183: 4 in and 2 out Garmin BlueNet network Ports: 4 Garmin Marine network: 0 ports USB: 2 ports (USB-C) Video in: 1 BNC composite & 2 HDMI (HDCP compliant), Video out: 1 HDMI J1939: 1 port	Built-in wireless connectivity NMEA 2000: 1 port NMEA 0183: 4 in and 2 out Garmin BlueNet network Ports: 4 Garmin Marine network: 0 ports USB: 2 ports (USB-C) Video in: 1 BNC composite & 2 HDMI (HDCP compliant), Video out: 1 HDMI J1939: 1 port	Built-in wireless connectivity NMEA 2000: 1 port NMEA 0183: 4 in and 2 out Garmin BlueNet network Ports: 4 Garmin Marine network: 0 ports USB: 2 ports (USB-C) Video in: 1 BNC composite & 2 HDMI (HDCP compliant), Video out: 1 HDMI J1939: 1 port	Built-in wireless connectivity NMEA 2000: 1 port NMEA 0183: 4 in and 2 out Garmin BlueNet network Ports: 4 Garmin Marine network: 0 ports USB: 2 ports (USB-C) Video in: 1 BNC composite & 2 HDMI (HDCP compliant), Video out: 1 HDMI J1939: 1 port

# Chartplotters and Combos

GPSMAP 8410

GPSMAP 8410xsv

GPSMAP 8412

GPSMAP 8412xsv

GPSMAP 8416

GPSMAP 8416xsv













Display size (diagonal)	10"	10"	12"	12"	16"	16"
Display type and resolution (pixels)	WUXGA - 1920 x 1200	WUXGA - 1920 x 1200	FHD - 1920 x 1080	FHD - 1920 x 1080	FHD - 1920 x 1080	FHD - 1920 x 1080
Touch- or keyed panel	Multitouch	Multitouch	Multitouch	Multitouch	Multitouch	Multitouch
GPS receiver	10 Hz GPS/GLONASS/ Galileo	10 Hz GPS/GLONASS/ Galileo	10 Hz GPS/GLONASS/ Galileo	10 Hz GPS/GLONASS/ Galileo	10 Hz GPS/GLONASS/ Galileo	10 Hz GPS/GLONASS/ Galileo
Standard GPS antenna	Internal (input for external)	Internal (input for external)	Internal (input for external)	Internal (input for external)	Internal (input for external)	Internal (input for external)
Number of waypoints	5000	5000	5000	5000	5000	5000
Number of routes	100	100	100	100	100	100
J1939 Support	Yes	Yes	Yes	Yes	Yes	Yes
NMEA 2000 compatible	Yes	Yes	Yes	Yes	Yes	Yes
NMEA 0183 compatible	Yes	Yes	Yes	Yes	Yes	Yes
Garmin Marine Network compatible	Yes	Yes	Yes	Yes	Yes	Yes
Preloaded map	Worldwide Basemap	Worldwide Basemap	Worldwide Basemap	Worldwide Basemap	Worldwide Basemap	Worldwide Basemap
Garmin Navionics+/Vision+ Compatible	Yes	Yes	Yes	Yes	Yes	Yes
Auto Guidance+	Yes	Yes	Yes	Yes	Yes	Yes
ActiveCaptain™ support	Yes	Yes	Yes	Yes	Yes	Yes
SailAssist	Yes	Yes	Yes	Yes	Yes	Yes
Wi-Fi® and ANT™ wireless connectivity	Yes	Yes	Yes	Yes	Yes	Yes
GRID™ 20 (Garmin Remote Input Device) compatible	Yes	Yes	Yes	Yes	Yes	Yes
Wireless remote compatible	Yes	Yes	Yes	Yes	Yes	Yes
FLIR® camera support	Yes	Yes	Yes	Yes	Yes	Yes
FUSION-Link™ support	Yes	Yes	Yes	Yes	Yes	Yes
Video input	1 HDMI	1 HDMI	1 HDMI	1 HDMI	1 HDMI	1 HDMI
Video output	1 HDMI	1 HDMI	1 HDMI	1 HDMI	1 HDMI	1 HDMI
AIS and DSC support	Yes	Yes	Yes	Yes	Yes	Yes
Sonar module support	Yes	Yes	Yes	Yes	Yes	Yes
Supported sonar frequencies		40kHz-250kHz CHIRP, 260/455/800/1200kHz CHIRP scanning (ClearVu and SideVu)		40kHz-250kHz CHIRP, 260/455/800/1200kHz CHIRP scanning (ClearVu and SideVu)		40kHz-250kHz CHIRP, 260/455/800/1200kHz CHIRP scanning (ClearVu and SideVu)
Transmit power		1 kW traditional, 1 kW CHIRP		1 kW traditional, 1 kW CHIRP		1 kW traditional, 1 kW CHIRP
Panoptix <sup>™</sup> support	Yes	Yes	Yes	Yes	Yes	Yes
Quickdraw Contours	Yes	Yes	Yes	Yes	Yes	Yes
Data card slots	2 micro SD	2 micro SD	2 micro SD	2 micro SD	2 micro SD	2 micro SD
Water rating	IPX 7	IPX 7	IPX 7	IPX 7	IPX 7	IPX 7
Mounting options	Bail, Flush or Flat	Bail, Flush or Flat	Bail, Flush or Flat	Bail, Flush or Flat	Bail, Flush or Flat	Bail, Flush or Flat
Power supply	10-32 V	10-32 V	10-32 V	10-32 V	10-32 V	10-32 V
Typical current draw at 12 Vdc:	2.0 A	2.7 A	2.4 A	3.1 A	3.5 A	4.2 A
Connections	Video in: 1 BNC, 1 HDMI,	Build-in wireless connectivity, NMEA 2000: 1 port, J1939, NMEA0183: 1 port, Marine Network: 2 ports, Video in: 1 BNC, 1 HDMI,	Video in: 1 BNC, 1 HDMI,	Video in: 1 BNC, 1 HDMI,	Video in: 1 BNC, 1 HDMI,	Video in: 1 BNC, 1 HDMI,
	Video out: 1 HDMI, USB	Video out: 1 HDMI, USB	Video out: 1 HDMI, USB	Video out: 1 HDMI, USB	Video out: 1 HDMI, USB	Video out: 1 HDMI, USB

GPSMAP 1222xsv/1222 & GPSMAP 1022xsv/1022

GPSMAP 1223xsv/1223 & GPSMAP 923xsv/923 & GPSMAP 723xsv/723

ECHOMAP Ultra 102sv & 122sv

ECHOMAP UHD2 65sv/75sv/95sv

ECHOMAP UHD2 55cv & 75cv

ECHOMAP Plus 45cv







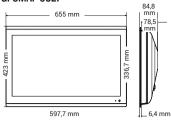




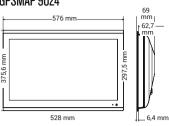


Display size (diagonal)	12" (1222xsv/1222) 10" (1022xsv/1022)	12" (1223xsv/1223) 9" (923xsv/923) 7" (723xsv/723)	10" (102sv/102) 12" (122sv/122)	6" (65sv) 7" (75sv) 9" (95sv)	5" and 7"	4,3" (45cv)
Display type and resolution (pixels)	WXGA - 1280 x 800 (1222xsv/1222) WSVGA - 1024 x 600 (1022xsv/1022)	WXGA - 1280x800 (1223xsv/1223) WXGA - 1280x720 (923xsv/923) WSVGA - 1014x600 (723xsv/723)	1280 x800	WXGA 6"/7" - 800x480 9"- 1024 x 600	WVGA - 800 x 480	QVGA - 272 x 480 (45cv)
Touch- or keyed panel	Keyed	Multitouch	Keyed Assist Multotouch	Keyed Assist Multotouch	Keyed	Keyed
GPS receiver (internal)	10 Hz GPS/GLONASS	10 Hz GPS/GLONASS	10 KHZ, Dual Band	10 Hz GPS/GLONASS	5 Hz GPS/GLONASS	5 Hz GPS/GLONASS
Standard GPS antenna	Internal (input for external)	Internal (input for external)	Internal (input for external)	Internal (input for external)	Internal (input for external)	Internal (input for external)
Number of waypoints	5000	5000	5,000	5000	5,000	5000
Number of routes	100	100	100	100	100	100
NMEA 2000 compatible	Yes	Yes	Yes	Yes	No	No
NMEA 0183 compatible	Yes	Yes	Yes	No	No	Yes
Garmin Marine Network compatible	Yes	Yes	Yes, with other ECHOMAP UHD2 sv models and ECHOMAP Ultra models only	Yes, with other ECHOMAP UHD2 sv models and ECHOMAP Ultra models only	Yes, wireless between other UHD2 models	No
Preloaded map	Worldwide Basemap	Worldwide Basemap	Worldwide Basemap	Garmin Navionics+ for UK, Ireland & NW mainland Europe	Garmin Navionics+ for UK, Ireland & NW mainland Europe	Garmin Bluechart for UK, Ireland & NW mainland Europe
Garmin Navionics+/Vision+ Compatible	Yes	Yes	Yes	Yes	Yes	No
Auto Guidance+	Yes	Yes	Yes	Yes	Yes	No
ActiveCaptain™ support	Yes	Yes	Yes	Yes	Yes	No
SailAssist	Yes	Yes	Yes	Yes	Yes	No
Wi-Fi® wireless connectivity	Yes	Yes	Yes	Yes	Yes	No
ANT™ wireless connectivity	Yes	Yes	Yes	Yes	Yes	No
GRID™ 20 (Garmin Remote Input Device) compatible	Yes	Yes	No	No	No	No
Wireless remote compatible	Yes	Yes	No	No	No	No
FLIR® camera support	Yes	Yes	No	No	No	No
FUSION-Link™ support	Yes	Yes	Yes	Yes	No	No
Video input	1 BNC	1 BNC Video Output: 1 HDMI 1243xsv/1243	No	No	No	No
AIS and DSC support	Yes	Yes	Yes	Yes	No	Yes
Traditional HD ID 77/200	Yes (xsv)	Yes (xsv)	Yes	Yes	Yes	Yes
Traditional HD ID 50/200	Yes (xsv)	Yes (xsv)	Yes	Yes	Yes	Yes
Traditional CHIRP	Yes (xsv)	Yes (xsv)	Yes	Yes	Yes	Yes
CHIRP ClearVü	Yes (xsv)	Yes (xsv)	Yes	Yes	Yes	Yes
CHIRP SIdeVü	Yes (xsv)	Yes (xsv)	Yes	Yes	No	No
Dual Channel CHIRP	No	No	No	No	No	No
Ultra High-Definition scanning sonar	No	Yes	Yes	Yes	Yes	No
Optional sonar support	Yes	Yes	Yes	No	No	No
Internal Sonar Sharing	Yes (xsv)	Yes (xsv)	Yes, with other ECHOMAP UHD2 sv models and ECHOMAP Ultra models only	Yes, wireless with another UHD2 chartplotter or via the Garmin Marine Network	Yes, wireless with another UHD2 chartplotter	No
Transmit power	1 kW traditional, 1 kW CHIRP (xsv)	1 kW traditional, 1 kW CHIRP (xsv)	600 W	Up to 500 W (RMS)	Up to 500 W (RMS)	Up to 500 W (RMS)
Panoptix <sup>™</sup> support	Yes	Yes	Yes	Yes	No	No
Preloaded Quickdraw Contours software	Yes	Yes	Yes	Yes	Yes	Yes
Data card slots	2 SD™ cards	2 MicroSD™ cards	2 MicroSD™ cards	1 MicroSD™ card	1 microSD™ card	1 MicroSD™ card
Water rating	IPX 7	IPX 7	IPX7	IPX 7	IPX7	IPX 7
Mounting options	Bail or Flush	Bail, Flush or Flat	Bail or Flush	Bail or Flush	Bail or Flush	Bail or Flush
Power supply	10-32 V	10-32 V	10-20 V	10-20 V	10-20 V	10-20 V
Typical current draw at 12 Vdc:	2.5 A	2.2 A (1223xsv/1223) 1.8 A (923xsv/923) 1.5 A (723xsv/723)	2.2 A (102sv) 2.5 A (122sv)	1.52 A	1.52 A	1.5 A
Connections	Built-in wireless connectivity, NMEA 2000: 1 port, NMEA 0183: 1 port, Marine Network: 2 ports, Video in:1 BNC	Built-in wireless connectivity, USB: 1 port, NMEA 2000: 1 port, NMEA 0103: 1 port, Marine Network: 2 ports (1223xsv/1223), 1 port (923xsv/923 & 723xsv/723), Video in: 1 BNC J1939 (1223xsv/1223)	NMEA 2000: 1 port, NMEA 0183: 1 in and 1 out Marine Network: 2 ports, for Internal Sonar Sharing and Panoptix			NMEA 0183: 1 in and 1 out

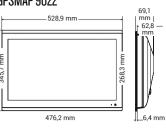
# GPSMAP 9027



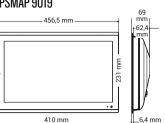
# GPSMAP 9024



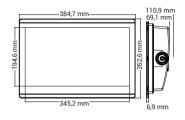
# GPSMAP 9022



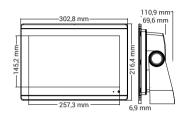
# **GPSMAP 9019**



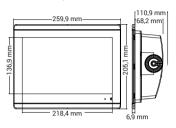
# **GPSMAP 8416/8416XSV**



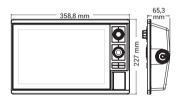
# **GPSMAP 8412/8412XSV**



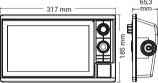
# **GPSMAP 8410/8410XSV**

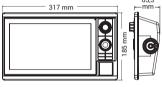


# **GPSMAP 1222 SERIES**

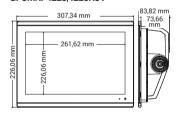


# **GPSMAP 1022 SERIES**

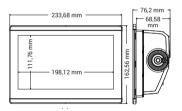




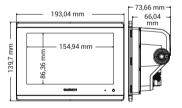




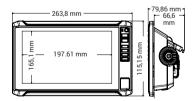
**GPSMAP 923/923XSV** 



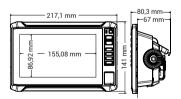
**GPSMAP 723/723XSV** 



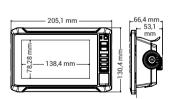
#### ECHOMAP UHD2 95SV



ECHOMAP UHD2 75SV



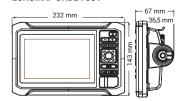
ECHOMAP UHD2 65SV



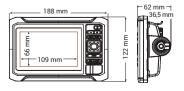
**ECHOMAP PLUS 45CV** 



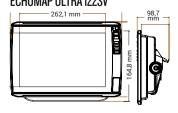
# ECHOMAP UHD2 75CV



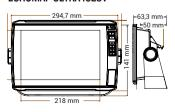
#### ECHOMAP UH2D 55CV



# ECHOMAP ULTRA 122SV



#### ECHOMAP ULTRA 102SV



# Instruments

**GHC 50 Autopilot Control** 

GMI 20

GNX Wind, GNX 20 & GNX 21

**GNX 120** 

**GNX 130** 











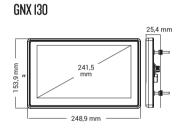


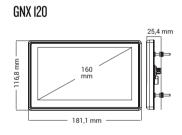
Bonded display	Yes	Yes	Yes	Yes	Yes
Display type	Colour, QVGA	Colour, QVGA	21-Inverted LCD, monochrome 20-Standard LCD, monochrome	Inverted LCD, monochrome	Inverted LCD, monochrome
Physical size (WxH)	5.5" x 4.1" x 2.0" (14.0 x 10.5 x 5.1 cm)	4.33" x 4.53" x 1.18" (110 mm x 115 mm x 30 mm)	110 x 115 x 30 mm (4.33" x 4.53" x 1.18")	180mm x 115mm (7.11" x 4.54")	248mm x 153mm (9.80" x 6.04")
Weight	247 g	247 g	230 g	380 g	820 g
Digit height	1.93" / 49 mm	1.93" / 49 mm	35mm \ 1.43" (GNX20/21)	51mm \ 2.0"	72mm \ 2.8"
LCD size (diagonal)	5"	4.0" / 102 mm	102mm \ 4.0"	159mm \ 6.3"	236mm \ 9.3"
LCD % of total size	39%	39%	40%	53%	53%
Number of big digits	3	3	3	4	4
Functions per page	1 to 4	1 to 4	1 to 3	1 to 3	1 to 3
Total data fields	50+	50+	50+	50+	50+
Background colours	RGB	RGB	RGB	RGB	RGB
Sunlight visible	Yes	Yes	Yes	Yes	Yes
Display update rate	1 Hz	1 Hz	Up to 8Hz	Up to 8Hz	Up to 8Hz
Operating temp	5°F to 158°F / -15°C to 70°C	5°F to 158°F / -15°C to 70°C	-15°C to 70°C \ 5°F to 158°F	-15°C to 70°C \ 5°F to 158°F	-15°C to 70°C \ 5°F to 158°F
Power consumption	3 W (Max light)	3 W (Max light)	350mW (no backlight) 450mW (no backlight)	360mW (no backlight) 400mW (no backlight)	360mW (no backlight) 400mW (no backlight)
Voltage range	9-16 V (from NMEA 2000)	9-16 V (from NMEA 2000)	9-16 V (from NMEA 2000)	9-16 V (from NMEA 2000)	9-16 V (from NMEA 2000)

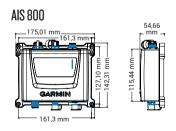
# GHC 50 7,8 mm 2.57\*

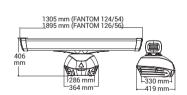
-140 mm



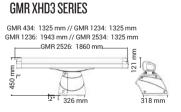






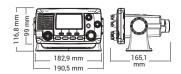


**GMR FANTOM SERIES** 





# **VHF SERIES**



112

# AIS and VHF



# Radars

Integral VHF antenna splitter

GMR Fantom 254/256 GMR Fantom 124/126

GMR 56 / 54

GMR 2536/1236/436 xHD3 GMR 2534/1234/434 xHD3

GMR 24 xHD3/18 xHD3

Yes

GMR 18HD3



Yes



Yes











Transmit Power	120W	120W	120W	25 kW/12 kW/4 kW	50W	4 kW	4 kW
Dimensions (diameter)	1928 mm (Fantom 126) 1328 mm (Fantom 124)	1928 mm (Fantom 126) 1328 mm (Fantom 124)	1928 mm (Fantom 56) 1328 mm (Fantom 54)	1938 mm (GMR 2536) 1325 mm (GMR 2534)	645 mm (Fantom 24x) 508 mm (Fantom 18x)	645 mm (24 xHD3) 508 mm (18 xHD3)	508 mm
Rotation Speed (revolutions/min)	24 & 48	24 & 48	24 & 48	24 and 48	24/48/60	Up to 60 rpm, depending on settings	24
Weight	23,6 kg (Fantom 126) 21,3 (Fantom 124)	23,6 kg (Fantom 126) 21,3 (Fantom 124)	23,6 kg (Fantom 56) 21,3 (Fantom 54)	30.4 kg (GMR 2536) 28,4 (GMR 2534)	9,5 kg (Fantom 24x) 7,7 kg (Fantom 18x)	8.7 kg (24 xHD3) 7.0 kg (18 xHD3)	7.0 kg
Horizontal beamwidth	1.25° (Fantom 126) 1.8° (Fantom 124)	1.25° (Fantom 126) 1.8° (Fantom 124)	1.25° (Fantom 56) 1.8° (Fantom 54)	1.1° (GMR 2536) 1.8° (GMR2534)	3.7° (Fantom 24x) 5.2° (Fantom 18x)	3.7° (24 xHD3) 5.2° (18 xHD3)	5.2°
Vertical beamwidth	23°	23°	23°	23°	25°	25°	25°
	96 nm / 6 m (Fantom 126) 72NM / 6 m (Fantom 124)		96NM / 6 m (Fantom 56) 72NM / 6 m (Fantom 54)	96 nm/20 m (2526) 72 nautical miles/20 m (434/436)	48 nm/6 m	48 nautical miles/20 meters	36 nautical miles/20 meters
Waterproof according to standard	IPX6	IPX6	IPX6	IPX6	IPX7	IPX7	IPX7
Power supply	10-32 V	10-32 V	10-32 V	10-32 V	10-32 V	11 - 32V	11 - 32 V
Power consumption (typical)	80 W	80W	80W	70 W (25 kW), 70 W (12 kW), 55 W (4 kW)	18.1-24.4 W (dependent on range setting)	40 W	40 W
Power consumption (standby)	10 W	10W	10W	18 W	4 W	15 W	15 W
Max Wind Load	80kt	80kt	80kt	12/25kW: 100kt 4kW: 80 knot <sup>1</sup>			
Temperature range	-15 to 55C	-15 to 55C	-15 to 55C	-15 to 55C	-15 to 55C	-25 to 70C	-25 to 70C
Guard zone with alarm	Yes	Yes	Yes	Yes	Yes	Yes	Yes
Cable length	15 m	15 m	15 m	15 m	15 m	15 m	15 m
Polarization	Horizontal	Horizontal	Horizontal	Horizontal	Horizontal	Horizontal	Horizontal
Trails	Heading-corrected, Adjustable	Heading-corrected, Adjustable	Heading-corrected, Adjustable	True	Heading-corrected, Adjustable	True	No
Dual Range	Yes	Yes	Yes	Yes	Yes	Yes	No

# **Fishfinders**

STRIKER Vivid 9sv

STRIKER Vivid 7cv/sv

STRIKER Vivid 5cv

STRIKER Vivid 4cv



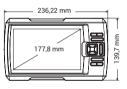






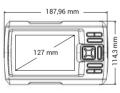
	-	_	_	-
Display Size (diagonal)	9.0"	7.0"	5.0"	4.0"
Display Resolution	800 x 480 WVGA	800 x 480 WVGA	800 x 480 WVGA	480 x 320 HVGA
Internal High-sensitivity GPS	Yes	Yes	Yes	Yes
Built-in Quickdraw	Yes	Yes	Yes	Yes
Built-in Wi-Fi®	Yes	Yes	No	No
CHIRP Traditional Sonar	Yes	Yes	Yes	Yes
Dual Frequency (50/200 kHz)	Yes	Yes	Yes	Yes
Dual Beam (77/200 kHz)	Yes	Yes	Yes	Yes
CHIRP ClearVü	Yes	Yes	Yes	Yes
CHIRP SideVü	Yes	No	No	No
Included Transducer	GT52HW-TM (High Wide CHIRP/ ClearVü/SideVü)	GT20-TM (CHIRP/ClearVü) or GT52HW-TM (High Wide CHIRP/ClearVü/SideVü)	GT20-TM (CHIRP/ClearVü)	GT20-TM (CHIRP/ClearVü)
Transmit Power - Included Transducer	250 W Trad 350 W ClearVü/SideVü	500 W Trad 500 W ClearVü	500 W Trad 500 W ClearVü	300 W Trad 300 W ClearVü
Frequencies Supported (kHz)	High-Wide CHIRP (150-240 kHz) ClearVü/SideVü (455/800 kHz)	CHIRP (77/200 kHz) ClearVü (455/800 kHz)	CHIRP (77/200 kHz) ClearVü (455/800 kHz)	CHIRP 77/200 kHz ClearVü (455/800 kHz)
Maximum Depth Capabilities with Included Transducer <sup>1</sup>	800 ft (traditional) 250 ft (ClearVü) 500 ft Left/Right (SideVü)	2,300 ft (traditional) 250 ft (ClearVü)	2,300 ft (traditional) 250 ft (ClearVü)	1,750 ft (traditional) 250 ft (ClearVü)
Waypoints	5,000	5,000	5,000	5,000
Audible Alarms	Yes	Yes	Yes	Yes
User Data Sharing Cable Compatible	Yes	Yes	Yes	Yes
Water Temperature Log/Graph	Yes	Yes	Yes	Yes
GPS Speed	Yes	Yes	Yes	Yes
Flasher	Yes	Yes	Yes	Yes

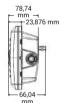
# STRIKER VIVID 9SV





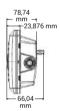
# STRIKER VIVID 7CV/SV





# STRIKER VIVID 5CV



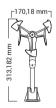


# STRIKER VIVID 4CV





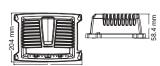
# **GWIND/GWIND WIRELESS 2**



# **GWIND RACE**



# GSD 24



# GSD 26



# GCV 10 AND GSD 25

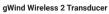




gWind

gWind Transducer







**GND 10** 





mm	610 x 345 r

Unit dimensions, WxHxD	610 x 345 mm	H=1180 mm	610 x 345 mm	170 x 90 x 50 mm
Weight	260 g	320 g	350 g	196 g
Cable length	25 m	25 m	N/A	NMEA 2000 (2m) Nexus network (5m)
Waterproof	IPX6	IPX6	IPX6	IPX6
Temp range	From -15°C to 70°C			
Voltage range	9-16V	9-16V	N/A	9-16V
Power usage	0.33W	0.33W	Solar powered	0.85W
Compass safe distance	N/A	N/A	N/A	0.1 m
Accuracy angle	Better than ±1.5°	Better than ±1.5°	Better than ±1.5°	N/A
Speed	Better than ±3%	Better than ±3%	Better than ±3%	N/A
NMEA 2000 Load Equivalency Number (LEN)	N/A	N/A	N/A	4
Wireless connectivity	No	No	Yes	No

Sonar Modules	GSD 24	GSD 25	GSD 26	GCV 10	GCV 20
		<u>a</u> u <u>o i</u> o	a series	<u>• • • • • • • • • • • • • • • • • • • </u>	
Physical size (WxHxD)	275 x 82 x 204 mm	192 x 66 x 251 mm	363 x 100 x 274 mm	192 x 66 x 251 mm	192 x 66 x 251 mm
White line	Yes	Yes	Yes	No	No
Waterproof according to standard	IPX7	IPX7	IPX7	IPX7	IPX7
Ultrascroll	Yes	Yes	Yes	No	No
Compatible with Dual Frequency transducers	Yes	Yes	Yes	No	No
Autogain technology	Yes	Yes	Yes	Yes	Yes
Power supply	10-35 V	10-35 V	10-35 V	10-35 V	10-35 V
Power consumption	2-29 W	2-29 W	5-94 W	10.5 W	10.5W
Max. depth1	5000 ft	ClearVü: 750 ft SideVü: 500 ft Traditional: 5,000 ft	10 000 ft	ClearVü: 750 ft SideVü: 500 ft	ClearVü: 750 ft SideVü: 500 ft
Fish symbol ID	Yes	Yes	Yes	No	No
Frequency	Traditional: 50/200, 77/200, 83/200 kHz	Traditional: 50/200, 77/200, 83/200 kHz Single Channel CHIRP. 40-250 kHz. Dual Channel CHIRP. 40-250 kHz. SideVü/ClearVü CHIRP. 455/800 kHz. CHIRP. 260/455 kHz	Traditional: 50/200, 77/200, 83/200 kHz Single Channel CHIRP. 40-250 kHz Dual Channel CHIRP. 40-250 kHz	SideVü/ClearVü CHIRP 455/800 kHz CHIRP. 260/455 kHz	SideVü/ClearVü CHIRP. 455/800/1200 kHz
Max. transducer angle Dual Frequency	45/10°	45/10°	45/10°	n/a	n/a
Depth Controlled Gain	Yes	Yes	Yes	No	No
See Thru compatible	Yes	Yes	Yes	No	No
Output power	Up to 2 kW	Up to 1 kW	Up to 3 kW	500 W	500 W
Garmin Marine Network compatible	Yes	Yes	Yes	Yes	Yes

Cameras

GC14 Marine Camera

GC200 Marine IP Camera









Video Resolution	976(H) x 582(V)	Up to 1920 x 1080P1	720p
Low-light vision	Up to 10 Meters	Up to 30 Meters	Up to 3 Meters
Water rating	IPX7	IPX7	IPX7
One-button startup			•
Pair multiple camera		•	•
Connection to Chartplotter	Composite Video	Ethernet	Wi-Fi®
Hardwired Power	12V (9-18VDC)	12V and POE (9-18VDC or PoE)	12V (10-30VDC)
Compass Safe Distance	6 1/8" (155 mm)		4" (100 mm)
Operating temperature	-10 to 50 (from 14 to 122)	-20 to 60 (from -4 to 140)	-20 to 60 (from -4 to 140)
Viewing angle, DxHxV(°)	95.0° x 69.0° x 52.0°	123° x 99° x 74°	183° x 160° x 90°
Weight	205 g	520 g	50 g
Unit dimensions	5.1 x 4.4 cm (2.0" x 1.7")	8.9 x 8.3 cm (3.5" x 3.25")	5.0 x 4.0 x 2.8 cm (2.0" x 1.6" x 1.1")
Power consumption	80mA (IR Off), 170mA (IR On)	210mA (IR Off), 370mA (IR On)	10 W

# Handhelds and Wearables



# **Autopilot Compatibility**

Steering Type	Vessel Size/Type and Overall Use	Recommended Core Pack	Drive Unit Type	Components Included in Core Pack	Required Components not Included in Core Pack
Hydraulic	Cruising applications only; for single engine outboard (150hp and below) vessels less than 25' long. Up to 150 cc	Compact Reactor 40 Hydrauilic Autopilot Starter Pack	1.0L Pump	Reactor 40 Compact ECU 1.0L Pump	3 or 5 ORB Male to 1/4" NPT female adapters     Hydraulic hose - machine-crimped or field     replaceable fittings. Minimum 1000psi     Hydraulic Tconnectors - varies by vessel     Hydraulic Shut-off valves - varies by vessel
Hydraulic	Cruising applications only; for single engine outboard (150hp and below) vessels less than 25' long. Up to 150 cc	Compact Reactor 40 Hydraulic Autopilot with GHC 50 Pack	1.0L Pump	Reactor 40 Compact ECU 1.0L Pump Shadow Drive	3 or 5 ORB Male to 1/4" NPT female adapters Hydraulic hose - machine-crimped or field replaceable fittings. Minimum 1000psi Hydraulic Teonnectors - varies by vessel Hydraulic Shut-off valves - varies by vessel
Hydraulic	Cruising applications only; for single engine outboard (150hp and below) vessels less than 25' long. Up to 150 cc	Compact Reactor 40 with Pump, GHC 50 and Shadow Drive Technology Pack	1.0L Pump	Reactor 40 Compact ECU 1.0L Pump Shadow Drive GHC 50	3 or 5 ORB Male to 1/4" NPT female adapters Hydraulic hose - machine-crimped or field replaceable fittings. Minimum 1000psi Hydraulic T-connectors - varies by vessel Hydraulic Shut-off valves - varies by vessel
Hydraulic	Single-cylinder applications. Up to 200 cc	Reactor 40 Hydraulic Autopilot	GHP 1.2L Pump	Reactor 40 ECU 10 Shadow Drive GHC 50	010-00705-64: GHP 1.2L Pump      3 or 5 ORB Male to 1/4" NPT female adapters     Hydraulic hose - machine-crimped or field     replaceable fittings. Minimum 1000psi     Hydraulic Tconnectors - varies by vessel     Hydraulic Shut-off valves - varies by vessel
Hydraulic	Dual-cylinder applications. 200 - 300 cc	Reactor 40 Hydraulic Autopilot	GHP 2.0L Pump	Reactor 40 ECU 10 Shadow Drive With / Without GHC 50	010-00705-63: GHP 2.0L Pump     3 or 5 ORB Male to 1/4" NPT female adapters     Hydraulic hose - machine-crimped or field replaceable fittings. Minimum 1000psi     Hydraulic Teonnectors - varies by vessel     Hydraulic Shut-off valves - varies by vessel
Hydraulic	Premium, recommended option for most hydraulic steering installations, including Verado®, power assist, and total cylinder volumes 100 - 370 cc. Recommended for high use, rougher waters, high performance, and slow speed applications. Also recommended for Evinrude G2 Dynamic Power Steering systems.	Reactor <sup>*</sup> 40 Hydraulic Core Pack with SmartPump <sup>*</sup> v2	SmartPump v2	Reactor 40 SmartPump v2 Shadow Drive With / Without GHC 50	3 or 5 ORB Male to 1/4" NPT female adapters     Hydraulic hose - machine-crimped or field replaceable fittings. Minimum 1000psi     Hydraulic T-connectors - varies by vessel     Hydraulic Shut-off valves - varies by vessel
Mechanical Steering	Total vessel displacements up to 28,500 pounds, with very low backdrive force required	Reator 40 Mechanical/ Solenoid/Retrofit Core Pack	Class A Linear Actuator	Reactor 40 ECU 12 GHC 50	010-11572-00: Class A linear actuator; has rudder feedback included
Mechanical Steering	Total vessel displacements up to 48,400 pounds	Reator 40 Mechanical/ Solenoid/Retrofit Core Pack	Class B Compact Linear Actuator	Reactor 40 ECU 12 GHC 50	010-12029-00: Class B linear actuator; has rudder feedback included
Mechanical Steering	Total vessel displacements from 48,000 to 79,000 pounds	Reator 40 Mechanical/ Solenoid/Retrofit Core Pack	Class B Linear Actuator	Reactor 40 ECU 12 GHC 50	010-11573-00: Class B linear actuator; has rudder feedback included
Mechanical Steering	Sailboats with non-Garmin drive units	Reator 40 Mechanical/ Solenoid/Retrofit Core Pack	Third-party Drive Unit	Reactor 40 ECU 12 GHC 50	Third-party drive unit 010-11533-00: Actuator Motor Cable, 010-11829-00: GRF 10 Rudder sensor; or 010-11532-00 + third party rudder sensor.
Mechanical Steering Steer by Wire	Sailboats with non-Garmin drive units  SeaStar Optimus, ZF Pod Drive, Yanmar, Evinrude G2 Intelligent Piloting System (including iDock)	Solenoid/Retrofit Core		ECU 12	010-11533-00: Actuator Motor Cable, 010-11829-00: GRF 10 Rudder sensor; or
J	SeaStar Optimus, ZF Pod Drive, Yanmar, Evinrude G2	Solenoid/Retrofit Core Pack Reactor 40 Steer-by-wire		ECU 12 GHC 50 Reactor 40	010-11533-00: Actuator Motor Cable, 010-11829-00: GRF 10 Rudder sensor; or
Steer by Wire	SeaStar Optimus, ZF Pod Drive, Yanmar, Evinrude G2 Intelligent Piloting System (including iDock)	Solenoid/Retrofit Core Pack  Reactor 40 Steer-by-wire Standard Core Pack  Reactor 40 Steer-by-wire Core Pack for Yamaha	Unit	Reactor 40 GHC 50  Reactor 40 GHC 50  Reactor 40 Autopilot Gateway	010-11533-00: Actuator Motor Cable, 010-11829-00: GRF 10 Rudder sensor; or
Steer by Wire Steer by Wire	SeaStar Optimus, ZF Pod Drive, Yanmar, Evinrude G2 Intelligent Piloting System (including iDock)  Yamaha Helm Master  Volvo IPS or Sterndrive (C3 or newer Volvo EVC Systems)	Reactor 40 Steer-by-wire Standard Core Pack  Reactor 40 Steer-by-wire Core Pack for Yamaha Helm Master  Reactor 40 Steer-by-wire	Unit	Reactor 40 GHC 50  Reactor 40 Autopilot Gateway GHC 50  Reactor 40 Autopilot Gateway	010-11533-00: Actuator Motor Cable, 010-11829-00: GRF 10 Rudder sensor; or
Steer by Wire  Steer by Wire  Steer by Wire	SeaStar Optimus, ZF Pod Drive, Yanmar, Evinrude G2 Intelligent Piloting System (including iDock)  Yamaha Helm Master  Volvo IPS or Sterndrive (C3 or newer Volvo EVC Systems) Aquamatic Sterndrive DPI	Reactor 40 Steer-by-wire Standard Core Pack  Reactor 40 Steer-by-wire Core Pack for Yamaha Helm Master  Reactor 40 Steer-by-wire Core Pack for Volvo-Penta  Reactor 40 Steer-by-wire Core Pack for Volvo-Penta	Unit	Reactor 40 GHC 50  Reactor 40 Autopilot Gateway GHC 50  Reactor 40 Autopilot Gateway GHC 50  Reactor 40 Autopilot Gateway GHC 50	010-11533-00: Actuator Motor Cable, 010-11829-00: GRF 10 Rudder sensor; or
Steer by Wire  Steer by Wire  Steer by Wire  Steer by Wire	SeaStar Optimus, ZF Pod Drive, Yanmar, Evinrude G2 Intelligent Piloting System (including iDock)  Yamaha Helm Master  Volvo IPS or Sterndrive (C3 or newer Volvo EVC Systems) Aquamatic Sterndrive DPI  Viking VIPER  Constant running hydraulic pump systems with solenoid	Solenoid/Retrofit Core Pack  Reactor 40 Steer-by-wire Standard Core Pack  Reactor 40 Steer-by-wire Core Pack for Yamaha Helm Master  Reactor 40 Steer-by-wire Core Pack for Volvo-Penta  Reactor 40 Steer-by-wire Core Pack for Viking Viper  Reactor 40 Mechanical/ Solenoid/Retrofit Core	Gateway Included Gateway Included Third-party Solenoid	Reactor 40 GHC 50  Reactor 40 Autopilot Gateway GHC 50  Reactor 40 Autopilot Gateway GHC 50  Reactor 40 Autopilot Gateway GHC 50  Reactor 40 GHC 20	010-11533-00: Actuator Motor Cable, 010-11829-00: GRF 10 Rudder sensor; or 010-11532-00 + third party rudder sensor.  010-11532-10: Solenoid Cable 010-11829-00: GRF 10 rudder sensor or

The Wireless Remote with gesture control is an optional accessory compatible with all Garmin autopilots listed; requires GHC50 or supported chartplotters.



# TIME TO USE YOUR GARMIN MARINE ELECTRONICS

To make using and understanding your Garmin electronics as easy as possible, we offer several online resources where you can watch informative videos that show our newest products in action. You can find videos that clearly explain and demonstrate everything from installation and set-up to step-by-step "How To Use" guidance that will help you get the most enjoyment and best performance from your Garmin electronics.



facebook.com/Garmin



twitter.com (@garmin)



youtube.com/garmin

# **MORE SERVICE**

Of course, if you don't find the answers or help you need from our video resources, we also provide a quick link to an extensive list of Frequently Asked Questions on a variety of topics that have been brought up by other Garmin Owners.

support.garmin.com

# **QUESTIONS?**

If you still haven't received the answer or explanation you need, then you can always contact one of our knowledgeable representatives by email or phone.



Garmin (Europe) Ltd Liberty House Hounsdown Business Park Southampton SO40 9LR United Kingdom



UK and Ireland Product Support Calls from outside UK: +44 870 850 1242 Calls within UK: 0808 238 0000



support.garmin.com

# EMEA OFFICES AND DISTRIBUTORS

Country:		
	Company:	Phone:
Algeria	Kant International	+213 23 320 520
Armenia	Globalgis LLC	+37 496445514
Austria	Garmin Austria	+49 (0) 89/858364-88
Azerbaijan	Intelligent Systems AZ LLC	+994 50 324 96 97
Bahrain	H Aldehaen Boats W.L.L.	+973 17290400
Belarus	Amnitex Ltd	+375 29 676 74 54
Belgium	Garmin Belux	+32 2663 78 03
Bulgaria	Bulgaria Geotrade-Ivanov Ltd	+359 2 9804004
Croatia Bosnia	Garmin Croatia	+385 1 2334033
Cyprus	C.A Petrides Ltd	+357 25 564200
Czech Rep	Garmin Czech	+420 221 985 450
Denmark	Garmin Denmark	+45 7071 6401
Egypt	Delta Communications	+20 2 2623 1111
Egypt	Suez Electronics Eng & Trd	+20 2 2274 2911
Estonia	Garmin Poland	+48 223003155
Finland	Garmin Nordic Finland Oy	+358 9 3158 3107
France	Garmin France	+331 55 69 33 99
Georgia	Geoland Ltd	+995 32 2922553
Germany	Garmin Deutschland	+49 89 858364880
Greece	Digital Tracer Electronics S.A	+30 2109840144
Hungary	Navi-Gate Kft.	+36 18012830
Iceland	RS Import	+354 577 6000
Iraq	Almasaha Company	+964 7901328852
Israel	Ronlight Health Ltd	+972 52 5677291
Italy	Garmin Italia SpA	+39 0236576411
Jordan	Navcom International	+962 79 9293710
Kazakhstan	Bassar Electronics Ltd	+7 700 4999728
Kuwait	Seas & Deserts Group	+965 1822288
Latvia	Garmin Poland	+48 223003155
Lebanon	Azzi Sport Marine S.A.R.L	+961 9850373/4
Lithuania	Garmin Poland	+48 223003155
Mauretania	Dahi Freres	+222 525 41 73
Malta	Medcomms Ltd	+356 21 335521
Moldova	Navi Solutions	+373 22 449933
Morocco	Soremar	+212 5 22 40 50 50
Netherlands	Garmin Nederland BV	+31357994055
Norway	Garmin Norway	+47 69799447
Oman	Bahwan Projects & Telecoms	+974 44986498
Poland	Garmin Poland	+31357994055
Portugal	Garmin Portugal	+34 93 2754497
Qatar	Jassim Ahmed Al Lingawi	+97 44413357
Romania	Garmin Romania	+40 753 019 328
Saudi Arabia	AMIT	+971 4 4011000
Slovakia	Conan s.r.o	+421 41 7002900
Sri Lanka	Techinnovators (PVT) Ltd	+94 112575808
Slovenia	Garmin Slovenia	+386 4 27 92 500
South Africa	Garmin Southern Africa (Pty) Ltd	+27 11 251 9999
Spain	Garmin Iberia	+34 93 2754497
Sweden	Garmin Sweden	+46 31 363 10 01
Switzerland	Bucher & Walt SA	+41 32 7559500
Tunisia	VMD	+216 70 73 20 70
	Baytekin Teknik Cihazlar Tic Ltd Sti	+90212 293 95 58
Turkey	•	
Turkey UAE	AMIT	+971 4 4011000
•	AMIT Navionika Co Ltd	+971 4 4011000
UAE Ukraine		
UAE	Navionika Co Ltd	+38044 299 85 04

GARMIN.COM